



VISITOR GUIDE

Rich HISTORY p. 19 INCREDIBLE BEACHES D. 32 SPEEDWAYS D. 30 LINE WORLD FAMOUS

p. 56

FREE

www.visitoswegocounty.com

WATCH THE VIDEO ON YOUTUBE

aoswegocountytourism

SALMON RIVER FALLS

Nestled 19 miles upstream from its namesake river, Salmon River Falls Unique Area is a crown jewel in Oswego County's great outdoors. Featuring a 110-foot waterfall overlooking a steep gorge, the scenic park offers seasonal and year-round trails for guests of all experience levels to enjoy – along with birding, fishing, snowshoeing and cross-country skiing. It's also a renowned destination for experienced ice climbers. Get your gear out and camera ready for an outdoor adventure!

[•]hoto By Austin DeMott

dec.ny.gov/lands/63578.html FOUR SEASONS OF FUN

Salmon River Falls Unique Area in Orwell is 112 acres of land with a spectacular 110-foot waterfall – all managed by the New York State Department of Environmental Conservation (NYSDEC).

Open year-round, the park includes an accessible Upper Falls Trail, a challenging Gorge Trail and great ice formations on the cliff face for winter climbers.

Snowmelt and spring rains create an impressive show over the falls while summer blooms with native plants and wildlife. A kaleidoscope of color peaks late September to mid-October and winter brings hearty adventurers to enjoy the falls' icy shimmer.

See p. 40 for four seasons of fun on other public lands.


OF CONTENTS CALL OUR HOTLINE AT: 1-800-248-4FUN (4386) FOR THE LATEST FISHING REPORT





| | | 8 |
|-------------------------------------------------------------------|-------|----|
| GENERAL INFORMATION | PAGE | E |
| Welcome Contact Information | 6 | ι |
| Seasonal Trip Planning Activity Chart | 9 | I |
| Major Events | 10-13 | (|
| ARTS & CULTURE | PAGE | ١ |
| Art Centers and Stages | 17 | |
| | | I |
| HISTORY | PAGE | |
| Historic Sites Including Underground Railroad | 20-21 | ľ |
| Forts | 22 | \$ |
| Fort Ontario and Fort Brewerton | | |
| NICHE ACTIVITIES | PAGE | |
| Diving | 24 | |
| Birding | 25 | |
| Cycling | 26 | |
| Golf | 27 | i. |
| Agritourism | PAGE | 0 |
| Agricultan | AGE | (|
| U-pick Locations plus Wineries, Distilleries, Breweries | 28 | • |
| | | |

| FAMILY FUN | PAGE |
|--------------------------|-------|
| Unique Attractions | 31 |
| Beaches | 32 |
| Camping | 34 |
| THE GREAT OUTDOORS | PAGE |
| Outdoor Recreation | 37 |
| Hidden Gems | 39 |
| Public Land | 40-45 |
| MOTORIZED SPORTS | PAGE |
| Snowmobiling | 46 |
| ATVs and Motocross | 48 |
| Speedways and Racetracks | 50-53 |
| FISHING | PAGE |
| Locations and More | 54-59 |
| BOATING | PAGE |
| Overview | 60 |
| Oswego Canal | 64 |
| Oneida Lake | 66 |





Call: +1.315.349.8233



From trolling on Lake Ontario for trophy trout, salmon and walleyes to fly fishing for wild brook trout in a freestone stream tucked away in the wilderness of the Tug Hill Plateau, Oswego County offers angling opportunities unmatched in New York State. Here are a couple videos of fishing Lake Ontario & the Salmon River from Oswego County. visit us online at: VISITOSWEGOCOUNTY.COM/FISHING

40 Airport Dr., Fulton NY COUNTY AIRPORT

The Oswego County Airport in Volney serves nearly 120,000 residents along with many national and international companies located in and near the county. The general aviation facility accommodates most private and charter aircraft and assists visitors upon arrival. Fuel, overnight tie-down and hangar space is available.

Oswego County's renowned recreation areas are just a short drive away. Visitors can skip the delays and hassle of larger commercial airports by arranging to have their charter captain, hunting guide, friend or rental car waiting when they arrive!

The airport office is open from 8 a.m. to 4 p.m. weekdays and the airport lounge is open 24 hours a day. For details, call 315.591.9130 or visit oswegocounty.com/airport

WELCOME

Located on the shore of Great Lake Ontario, in the center of New York State, Oswego County offers four seasons of fun for everyone. Whether you love to play in the great outdoors, explore note-worthy historic sites, enjoy thrilling festivals or simply relax on a white sandy beach and watch a spectacular sunset, come see what awaits you in Oswego County.

Discover abundant natural resources such as the majestic 110-foot Salmon River Falls Unique Area and a year-round, world-class fishery. Explore fascinating historic sites such as Fort Ontario State Historic Site and Safe Haven Holocaust Refugee Shelter Museum. Enjoy a full calendar of colorful events that include Oswego's Harborfest, Central Square's Apple Festival and the Oswego County Fair in Sandy Creek.

This guide features highlights of our many attractions and lists a sizeable roster of hospitable lodgings, delectable eateries and eclectic shopping options. You'll find that it's easy to get here, but harder to leave once you've experienced all the area has to offer!

David Turner **OSWEGO COUNTY TOURISM DIRECTOR**





Sunset on the horizon over North Sandy Pond. Photo by MicAnthony Hay.

® I LOVE NEW YORK is a registered trademark and service mark of the New York State Department of Economic Development; used with permission.

Oswego County CONTRIBUTORS

TOURISM STAFF

Director: David Turner

Deputy Director: Daniel Breitwea

Senior Public Information Officer: Kelly Jordal

Public Information Officer: Savannah Wyckoff

Marketing and Design Specialist: David Owens

Tourism & Public Information Specialists: Lisa L. Gray Jennifer Longley

Tourism & Public Information Ligison. Raven Ahart

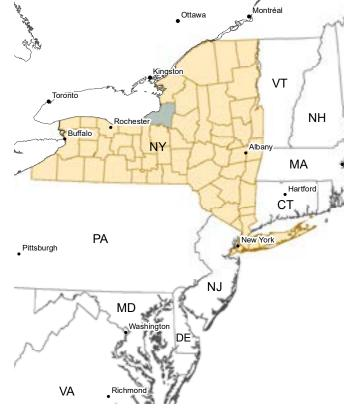
CONTRIBUTORS

325 Studios Demetri Andritsakis Matt Baldelli Andy Bliss Susan Brathen СМОО Austin DeMott Flylords Media Stu Gallagher Brien Hansen Mic-Anthony Hay Kyle Hurley Robert Kenney Paul Lear Linda Middleton NOAA Karen Noyes Julian Parker Burns Salmon River Fine Arts Center Brandon Schwerdt Brad P. Smith SUNY Oswego

DISCLAIMER: This guide was developed as a marketing tool and is meant to provide an overview of the tourism opportunities in Oswego County, New York. Oswego County Tourism does not specifically endorse any attraction, outfitter, property, advertiser, or location. Nor does Oswego County Tourism accept any liability for trips to the area based on the contents of this guide. Additionally, users should always refer to the NYS DEC for any specific questions regarding regulations.

ABOUT OSWEGO COUNTY






stablished in 1816 through an act of the New York State Legislature, Oswego County occupies 968 square miles on the southeastern shore of Lake Ontario. It is comprised of two cities, 10 villages and 22 towns. Twenty-five districts make up the Oswego County Legislature which works to deliver a variety of services and ensure a high quality of life for residents. Business and educational opportunities also abound here.

The county is easily accessible by land, air and water. Interstate 81 and NYS Rte. 481 pass through the county, which is located just north of I-90 – the New York State Thruway. The Oswego County Airport sees more than 25,000 take-offs and landings each year and the 23mile Oswego River Canal is part of the New York State Canal System and the historic Erie Canalway National Heritaae Corridor.

Situated between Great Lake Ontario, the Tug Hill Plateau and Oneida Lake, Oswego County is rich in natural beauty. The region's unique geography provides a wide array of year-round recreational experiences for residents and visitors alike. In addition, Oswego County offers fascinating history, family-friendly festivals and welcoming hospitality!



LRS ROD SERIES

UNMATCHED DURABILITY.

Specifically designed for Great Lakes salmon and steelhead.

- Fly Rods
- Center Pinning Rods

FIND WHAT YOU

Ν

IN NEW YORK STATE

SALMON RIVER | PULASKI

ILOVENY.COM

POWERFUL RODS WITH

ecousies

- Spinning and Casting Rods

Activity Planning Chart

FOUR SEASONS OF FUN

| Activity | JAN | FEB | MAR | APR | MAY | JUN | JUL | AUG | SEPT | ост | NOV | DEC |
|------------------------------------------|-----|-----|-----|-----|-----|-----|-----|-----|------|-----|-----|-----|
| Tributary Fishing | | | | | | | | | | | | |
| Ice Fishing | | | | | | | | | | | | |
| Snowmobiling | | | | | | | | | | | | |
| Cross Country Skiing / Snowshoeing | | | | | | | | | | | | |
| Maple Season | | | | | | | | | | | | |
| Derby Hill / Birding | | | | | | | | | | | | |
| Charter Fishing | | | | | | | | | | | | |
| Motorsports | | | | | | | | | | | | |
| Golf | | | | | | | | | | | | |
| ATV | | | | | | | | | | | | |
| Canoeing / Kayaking | | | | | | | | | | | | |
| Camping | | | | | | | | | | | | |
| Beaches | | | | | | | | | | | | |
| Berry Picking | | | | | | | | | | | | |
| Apple / Pumpkin Picking | | | | | | | | | | | | |
| Christmas Tree Picking | | | | | | | | | | | | |

8 Oswego County Visitor Guide

ourtery of Olivingo County Tourism C Bried P. Smith

Area ton

POPULAR ANNUAL **EVENTS**

• Swego County is home to fun, family-friendly events that entertain residents and visitors alike all vear!

Dig into the past with an annual history and archaeology conference offered by Fort Ontario State Historic Site every spring. Expert speakers delve into hidden stories and major events. Later in the year, join the popular ghost hunt at the old military site on a crisp autumn night.

Check out hot cars on hot summer nights in Pulaski with Salmon River Cruise Nights, hosted by the Pulaski Boylston Snowmobile Club. Immerse yourself in local musical talent with Porchfest in Oswego and Fulton. Musicians are invited onto residents' porches to perform lively music to neighbors and passersby.

Step back in time at the Fort Brewerton Historical Society with a re-enactor encampment. Bring the kids to Fulton for Big Truck Day which offers more than 50 vehicles for them to explore. The Fulton Fall Festival features live music, entertainment, activities, food trucks and more.

No matter the season or the reason, there's always something fun to do in Oswego County! For a current calendar of events, go to www.visitoswegocounty.com.

FOR A FULL CALENDAR OF EVENTS: VISITOSWEGOCOUNTY.COM

Oswego County Tourism 46 E. Bridge St. Oswego NY 13126 315.349.8322



January / Pulaski NY SALMON RIVER WINTER FESTIVAL

Winter fun for the whole family! Build a snowman and enjoy arts and crafts. Take a nature walk or snowmobile ride and visit the historical society and arts center. Be the judge in food contests and listen to great bands at local venues.



February / Fulton NY **GREAT EASTERN** WHITEOUT

Join the winter excitement at the largest vintage and antique snowmobile show and swap meet in the Northeast. With sleds of all kinds, this event draws a variety of enthusiasts to get their fill of snowmobile racing, swapping and exhibiting.



January / Boylston NY **STONE WALL** CLASSIC

Coined as the Northeast's signature snowshoe event, this race features a mass start of well over 100 snowshoers - all competing on one of the most relentless courses anywhere in the world. An unforgettable event for participants and spectators alike.



February / Boylston NY **WINDNA FOREST** TOURATHON

For over 40 seasons, the Tourathon has met its promise to delight Nordic skiers from across the U.S. and beyond. Lake effect snow and professional grooming equipment provides race participants with unrivaled conditions. The event offers 12.5k, 25k and 50k races.



March / Boylston NY **FESTIVAL OF** FLAKES

Beyond a doubt, the IditaFAT distinguishes itself from other races. A true fat bike event, tires less than 3.5 inches will not be allowed to compete. The IditaFAT offers distances of 12k, 25k or 50k, depending on course conditions.



Memorial Day Wkd / Fulton NY **MEMORIAL DAY** SALUTE

The proud tradition of commemorating Memorial Day begins with a morning parade from the East side to the Fulton War Memorial. Throughout the day and night activities honor the occasion, including family entertainment and beautiful fireworks.

March / Boylston NY FLAKES

solo or on a team.



waterfront.



FESTIVAL OF

The SnoFatShu duathlon beains with a snowshoe lea of approximately 5k, followed by 10-20k of fat bike trail racing heaven (distance depends on snow conditions) and a final 5k snowshoe lap. Racers compete



WATERFRONT

Part of National Safe Boating Week, this event allows visitors to explore the Historic Maritime District. Tour the H. Lee White Maritime Museum, view its collection of watercrafts, learn about boater safety and upcoming events on the



Spring / Mexico NY **DERBY HILL** MIGRATION

On average, 40,000 raptors are counted here during the annual northern migration, making Derby Hill one of the best spring hawk-watching sites in North America. Along with 15 species of raptors, impressive numbers of waterfowl and other birds can also be sighted here.



July / Oswego NY FORT ONTARIO **ENCAMPMENTS**

Re-enactment troops from around the country assemble at Fort Ontario for a weekend of living history. The event features period-appropriate games, cooking, crafts, antique weapons and artillery, camp life, demonstrations and reenactments.



July / Brewerton NY **FIREWORKS ON** THE RIVER

The day starts with an annual outdoor craft and vendor festival, combined with a Kid Zone at the Riverfront Park in Brewerton and the "Blessing of the Fleet" on the NYS pier. Later, enjoy fireworks over the Oneida River at dusk.



July / Oswego NY

OSWEGO HARBORFEST

Oswego's Harborfest is an admission free festival featuring music on multiple stages throughout the city of Oswego. Add food, craft and retail vendors, the midway and Grucci Brothers' fireworks spectacular, and this four-day event has something for everyone!



July / Lake Ontario **PRO/AM FISHING** TOURNAMENT

Launching from the port of Oswego, the Little Salmon River in Mexico and Port Ontario at the mouth of the mighty Salmon River, professional and amateur fishing teams angle to land hefty steelhead, salmon and trout – and maybe even break a record!



August / Fulton NY **FULTON JAZZ FESTIVAL**

Enjoy a fun-filled weekend of amazing music, great food and good times. Fulton Jazz Festival brings you the very best in jazz, from world-renowned artists to local talent. Come early and stay late to take it all in!

July / Fulton, Minetto, Oswego

OSWEGO **PADDLEFEST**

Kayakers and canoeists are encouraged to enjoy the unique beauty of the historic Oswego River and Canal by "locking through" four canal locks. Paddlers launch from Fulton or Minetto, with both courses ending at Wright's Landing Marina in the city of Oswego.



August / Sandy Creek NY **OSWEGO COUNTY** FAIR

Since 1858, the Oswego County Fair features fun for the entire family: children's activities, entertainment, music, dairy and poultry show, 4-H presentations, antique tractor pulls, demolition derby, rides, commercial vendors, a wide variety of food and attractions.



August / Boylston NY WINDNA DEERFLY **TRAIL RUN**

If trail running is a miniadventure, the annual DeerFly Trail Run delivers with a variety of trails and terrain. The wellmarked and fully maintained course is just over four miles. Novice and experienced runners alike will enjoy the comradery and experience this race offers.



October / Oswego NY **CNY PUMPKIN FESTIVAL**

Check out the fall festival that has it all in Washington Square (East) Park. The annual event features kids' activities, amusement rides, vendors, crafters, fresh produce, food, pony rides and pumpkins of all sizes. Fun for the whole family!







Labor Day Wknd / Oswego NY BUDWEISER **CLASSIC WKND**

The Budweiser International Classic 200 is one of the oldest, most storied and prestigious events in supermodified racing. Held on Labor Day weekend each year, the event culminates a week-long celebration of racing and other track activities.



September / Central Sq NY CENTRAL SQUARE **APPLE FESTIVAL**

Kick off the fall season at this annual event which has celebrated everything apples for more than 35 years! It features crafts, entertainment, demonstrations, games, amusement rides and a variety of food and fun for the entire family.



October / Phoenix NY

LOCKTOBERFEST

Celebrate the fall harvest season on the Oswego Canal! The festival features music, food vendors, street performers, local artisans and fun family activities. Adults can enjoy locally brewed craft beers, wine tastings, cider, wine slushies and more.



October / Oswego NY NAPA SUPER **DIRT WEEK**

Super DIRT Week is "Racing's Biggest Party!" The event showcases the best drivers in the Northeast and mid-Atlantic as they tackle the historic "Steel Palace" - Oswego Speedway. An annual pilgrimage for thousands of race fans from across the U.S. and Canada.

HARBORFEST FIREWORKS

very year, Grucci Brothers' fireworks spectacular lights up the sky on the last full night of Oswego's Harborfest. The visually stunning display captivates viewers with choreographed pyrotechnics, seamless transitions and popular soundtracks. A sixth-generation, family-owned company, Grucci Brothers have delighted audiences around the world since 1850. Applauded for their artistry and scientific innovation, Grucci Brothers are double Guinness World Record holders who have displayed over Olympic games, presidential inaugurations and other celebrations around the globe. **See p. 10-13 for a full list of "Popular Events" in Oswego County.**

Photo By Kyle Hurley

Various Parks, Oswego NY

THE FAMILY Experience

Since 1988, Oswego Harborfest has grown from a small local event celebrating the Port City to a regional festival attracting roughly 75,000 people.

Always admission free, Harborfest has something for everyone. From music performances to attractions to a thrilling midway, people of every age will find something to enjoy.

Craft and merchandise vendors are a shopper's delight and delectable treats are sure to satisfy any appetite.

The crowning feature of this four-day festival is a spectacular firework display engineered by the worldfamous Grucci Brothers.

See p. 30 for more "Family Fun"

ARTS & CULTURE COLOR YOUR WORLD

OSWEGO COUNTY offers a variety of opportunities to experience the arts and

stretch the bounds of your creativity.

The Art Association of Oswego offers free art exhibitions as well as low-cost art classes. There are options for learning to paint or sculpt that perfect piece of pottery. Stop by the center for its "Art with Coffee" program to enjoy a morning beverage while creating your next masterpiece.

The Salmon River Fine Arts Center in Pulaski hosts classes for everyone from youth to seniors. Learn how to throw clay, draw or paint under the guidance of talented instructors. The Center also hosts exhibits throughout the year featuring the work of local artists.

The CNY Arts Center in Fulton is the place to be for a wide variety of arts programming that ranges from visual to culinary. Classes are available for beginner to experienced students. The Center hosts theatrical shows and provides opportunities for people to participate and attend theatre workshops to craft their acting skills.

The Oswego Players is one of the longest-running community theatre groups in New York State. Whether on stage or behind it, the participants are local community members dedicated to providing shows that are sure to delight all who attend.

SUNY Oswego also provides a creative atmosphere. It is home to the Tyler Hall Art Gallery, which features interdisciplinary exhibits from college students, faculty and staff. It is also home to ARTSwego, a catalyst for high quality arts programs that often showcase national and international artists. Serving as a bridge between the college and the community, its programming offers something for everyone. Discover Oswego County's mural trail – including Dr. Mary Walker. river's end bookstore Oswego NY

BRIDGE STREET MAKERS

20 Bridge St., Pulaski 315.529.5705

bridgestreetmakers.com

Various types of art classes for people of all ages and skill.

CNY ARTS CENTER

121 Cayuga St., Fulton 315.598.2787

cnyartscenter.com

Community arts center engages public with classes, camps, theatrical productions and more!

KALLET THEATER

4842 N. Jefferson St., Pulaski 315.298.0007

kallettheater.com

Focal point for the Pulaski community hosting various events and community activities.

OSWEGO CINEMA 7

138 W. Second St., Oswego 315.343.6361

oswego.zurichcinemas.com Local movie theater offers the latest in films and entertainment for all ages.

<u>oswego</u> music hall

41 Lake St., Oswego 315.695.6477

oswegomusichall.org Coffeehouse atmosphere features quality touring musicians, singers and songwriters of many genres.

<u>oswego</u> opera theater

P.O. Box 3039, Oswego 315.343.4803

oswegooperatheater.com

Annual fully staged musical productions involving local musicians and venues throughout Oswego.

SALMON RIVER FINE ARTS

4848 Jefferson St., Pulaski 315.298.7007

salmonriverfineartscenter.com

Fine arts center enriches community with classes, exhibits and competitions in various mediums.



BL LODE WHENHER MILLING BURNING WROSEPROWI

OPEN DAILY July & August 10-5

Lighthouse Toucs Historic Vessels 400 years of Maritime history


www.hlwnnn.org 315.342.0480

Weekends: January through April by appointment



On YouTube Follow: @oswegocountytourism





mmer Gefanas Otwatti NY - Fort Ontario, sandy.

Fishing North Sandy Pond, M voler Salmon - Great Lakes Fahing Tips From the Captains. Lake ... Bass, Pickevel, Perch and More 214 since - 5 incoding age



Deelbead Fishing Ton, Pepturing All. Seasons Sports (Dec. 2021) - Pulaski...



w York State's Tup Hill Region er) - Featuring Locations.

Featuring Fat Nancy's Tackle S 5.26 stand - 1 star and



1. max and



n of Super DiRT Work

FLow NY - Visit Lake Ontario Nexturing Ft. Ontario, sandy be

Tup Hill and Beyond - Featuring

Over 100 Miles of Thailul ATV on

18 Oswego County Visitor Guide





LOCAL HISTORY **GLOBAL IMPACT**

OSWEGO COUNTY'S rich heritage is told in museums and historic sites across the county. Fort Ontario is the only U.S. military site to play a part in every American campaign - from the French and Indian War in the colonial era to current deployments in the Middle East.

It served as the Fort Ontario Emergency Refugee Shelter during World War II when nearly 1,000 Holocaust refugees came to Oswego as guests of President Franklin D. Roosevelt. It's been said that this is where the Holocaust first came to America because citizens and the press first heard personal accounts of Nazi persecution from its victims. Stories of the war and its atrocities then went from the back to the front pages of newspapers. Learn more about the only U.S. refugee shelter of WWII at the Safe Haven Holocaust Refugee Shelter Museum.

With the most Underground Railroad sites in the state (according to the National Register of Historic Places), Oswego County pays homage to this history at the Starr Clark Tin Shop and Underground Railroad Museum. It is housed in the original tin shop, which was a central gathering place for residents and a known center for abolitionist activity in Mexico. The building has been restored and contains an interpretive display about this chapter in American history and how local citizens helped freedom-seekers.

The Half-Shire Historical Society is located in the former Richland Elementary School building. The group holds special exhibits on rural farm life from 1800-1950, along with extensive genealogical research materials and a historical collection of the county's northern towns.

Oswego County's residents have long played a role in shaping American history. From a position in Mexico, NY, Revolutionary War hero and American spy Silas Town overheard British Brig. Gen. St. Leger's plans to attack Fort Stanwix in Rome, NY. He was able to forewarn the troops, thus staving off the attack and possibly changing the tide of the war. Stationed at Fort Ontario in the early 19th century, James Fenimore Cooper

it in his works.

Oswego was the home of Dr. Mary Walker, who served in the Civil War and became the first and only woman to be awarded the U.S. Congressional Medal of Honor. More recently, Oswego native Noel Francisco served as Solicitor General of the United States from 2017 to 2020, becoming the first Asian American to be confirmed to the post.

drew inspiration from Oswego County's scenic beauty and included descriptions of

HISTORIC SITES

BRIDGE HOUSE MUSEUM

55 State St., Phoenix 315.695.1308 www.bridgehousebrats.com

BRISTOL HILL **CONGREGATIONAL CHURCH**

3199 NYS Rte. 3, Fulton 315.593.1114 www.facebook.com/bristolhillucc

CASEY'S COTTAGE

Mexico Point Park, Mexico 315.963.7657 www.mexicopointpark.com

CENTRAL SQUARE COMMUNITY HISTORICAL SOCIETY

3125 East Ave., Central Square 315.676.2682 villageofcentralsquare-ny.us

CENTRAL SQUARE RAILROAD MUSEUM

132 Railroad Ave., Central Square 315.675.8688 villageofcentralsquare-ny.us

CLEVELAND HISTORICAL SOCIETY

6 North Street Rd., Cleveland 315.675.8225 facebook.com/ ClevelandHistoricalSociety/

FORT BREWERTON/OLIVER STEVENS **BLOCKHOUSE MUSEUM**

9 U.S. Rte. 11, Central Square 315.668.8801 www.fortbrewerton.net/

FORT ONTARIO STATE HISTORIC SITE

1 E. Fourth St., Oswego 315.343.4711 www.fortontario.com

H. LEE WHITE MARITIME MUSEUM

1 W. First St. Pier, Oswego 315.342.0480 hlwmm.org

HALF-SHIRE HISTORICAL SOCIETY

1100 Co. Rte. 48. Richland 315.298.2986 www.halfshire.org

HANNIBAL HISTORICAL SOCIETY

162 Osweao St., Hannibal 315.564.5650 facebook.com/100069351671199

JOHN WELLS PRATT HOUSE MUSEUM

177 S. First St., Fulton 315.598.4616 pratthousemuseum.org

MEXICO HISTORICAL SOCIETY MUSEUM

65 S. Jefferson St., Mexico 315.963.3129 mexiconyhistoricalsociety.com

OSWEGO COUNTY HISTORIAN AND RECORDS CENTER

394 E. River Rd., Oswego 315.349.8460 oswegocounty.com

OSWEGO TOWN HISTORICAL SOCIETY

2320 Co. Rte. 7, Oswego 315.343.2586 townofoswego.com

PULASKI **HISTORICAL SOCIETY MUSEUM**

3428 Maple Ave., Pulaski 315.298.4650 pulaskihistoricalsociety.org

RICHARDSON BATES HOUSE MUSEUM

135 E. Third St., Oswego 315.343.1342 rbhousemuseum.org

SAFE HAVEN HOLOCAUST **REFUGEE SHELTER MUSEUM**

2 E. Seventh St., Oswego 315.342.3003 www.safehavenmuseum.com

SALMON RIVER VISITOR CENTER & SPORTFISHING MUSEUM

pulaskifishingmuseum.org

SALMON RIVER LIGHTHOUSE

5 Lake Rd. Extension, Port Ontario 757.287.0426/315.509.4208 salmonriverlighthousemarina.com

SCHROEPPEL HISTORICAL SOCIETY

486 Main St., Phoenix 315.695.6880 facebook.com/ SchroeppelHistoricalSociety

SPY ISLAND

Mexico Point Park, Mexico 315.963.7657 www.mexicopointpark.com

WEST MONROE HISTORICAL SOCIETY

2355 NYS Rte. 49, West Monroe 315.676.7414 facebook.com/100057654361361

WEST PIERHEAD LIGHTHOUSE

Oswego Harbor, Oswego 315.342.0480 hlwmm.org

UNDERGROUND RAILROAD SITES

| SITE OF TUDOR E. | SITE OF BENJAMII | | | | |
|---------------------------|----------------------|--|--|--|--|
| AND MARIE GRANT HOUSE | SUSAN HOCKLEY | | | | |
| 134 W. Bridge St., Oswego | 19 E. Sixth St., Osv | | | | |
| NATHAN AND CLARISSA | OSWEGO | | | | |
| GREEN HOUSE | PUBLIC LIBRARY | | | | |

98 W. Eighth St., Oswego

120 E. Second St., Oswego

JOHN AND HARRIET MCKENZIE HOUSE

OSWEGO HARBOR

Oswego

96 W. Eighth St., Oswego

BUCKOUT-JONES BUILDING

7 W. Bridge St., Oswego

MARKET HOUSE

51 E. Oneida St., Oswego

NEW COVENANT

DANIEL AND MIRIAM PEASE HOUSE

OSWEGO **RIVER CANAL**

Oswego

JOHN B. AND LYDIA EDWARDS HOUSE

144 E. Third St., Oswego

HAMILTON AND RHODA LITTLEFIELD HOUSE

44 E. Oneida St., Oswego

ORSON AMES HOUSE

3330 Main St., Mexico

159 Water St., Oswego

EDWIN W. AND CHARLOTTE CLARKE HOUSE

80 E. Mohawk St., Oswego

RIVERSIDE CEMETERY

4024 Co. Rte. 57, Oswego

SITE OF DAVID

AIN AND Y HOUSE

swego

CEMETERY AND SITE OF OLIVE AND SIDNEY CLARKE HOUSE

NYS Rte. 104 (by Lowes), Oswego

COMMUNITY CHURCH

261 Cemetery Rd., Oswego

KILBURNE HOUSE

NYS Rte. 104, New Haven

New York State Trail HAUNTED HISTORY

New York State's Haunted History Trail highlights a collection of eerie, haunted places steeped in decades of history. Keep your senses tuned for strange and unusual activity as you explore Oswego County's stops on the trail - Fort Ontario State Historic Site, Starr Clark Tin Shop and Underground Railroad Museum and Casey's Cottage.

Take a guided Haunted Oswego Tour to learn about the specters that haunt the streets, tunnels, homes and businesses around the Port City. You'll hear stories that have flourished by word-of-mouth over the years. These tales are sure to enchant and entertain you - and perhaps send a chill up your spine!

For more information visit hauntedhistorytrail.com/about/ oswego-county



FORT ONTARIO

1 E. Fourth St., Oswego NY

The fourth and current Fort Ontario State Historic Site shows the fort as it was between 1863-1872. There are two guardhouses, a powder magazine, a storehouse, an enlisted men's barracks, an Army office building and unfurnished officer's quarters.

The fort had been destroyed and rebuilt during the French and Indian War, the American Revolutionary War and the War of 1812. It served as an Army hospital during World War I and a refugee shelter during WWII before being decommissioned in 1946.



FORT BREWERTON

9 U.S. Rte. 11, Central Square NY

Known as the "pre-historic capital of New York State," the Oneida Lake and River area was home to Indigenous Americans for thousands of years as these waterways were important east-west travel routes.

In the mid-18th century, the British also consid- line its location on the site.

ered the strategic location ideal and, with permission from the Iroquois League, constructed an eight-point star fortification that housed approximately 130 soldiers and their supplies. The original fort no longer exists, but earthen embankments out-

BIRTHPLACE OF U.S. REFUGEE POLICY REFUGEES FIND 'SAFE HAVEN' AT FORT ONTARIO, OSWEGO, NY

By Paul Lear, Fort Ontario State Historic Site Manager

pon establishment of the War Refugee Board (WRB) by order of President Franklin D. Roosevelt on January 22, 1944, the United States became the first country with a refugee policy. The WRB was tasked with providing rescue and relief to the remaining Jews of Nazi-occupied Europe. WRB urged America's allies to accept refugees in their countries and territories, but received little cooperation when the U.S. failed to set an example by establishing its own camps. Nazi officials also mocked the allies for their hypocrisy and antisemitism and cited the United States for its discrimination

of African-Americans and other minority groups.

To demonstrate that the U.S. was serious about helping the Jews of Europe, President Roosevelt chose Fort Ontario in Oswego, NY as the site of an "emergency refugee shelter." On August 5, 1944, nearly 1,000 Holocaust victims, who all signed papers agreeing to return to Europe when the war ended, arrived at Fort Ontario. Many had applied for visas to emigrate to the U.S. and were awaiting a decision. Some had relatives living in America, and others had children serving in the U.S. military. Few had homes or families to return to.

The Fort Ontario refugees were the focus of a national controversy on the part of anti-immigration, antisemitic and anti-refugee members of Congress and American citizens who opposed their entry into the country from the start and tried to force them back to Europe when the war ended. Despite efforts on their behalf by sympathetic WRB officials, private agencies, Oswegonians, the refugees' families and influential friends such as Eleanor Roosevelt, it took 18 months before a solution was found to the dilemma at Fort Ontario. On December 22, 1945, President Harry S. Truman directed the Secretary of State and Attorney General in a general order to adjust the status of the Fort Ontario refugees and allow those who wished to remain in the U.S. to stay.

The Fort Ontario refugees were the first group of refugees allowed into the U.S. outside the quota system based on national origins established with the Immigration Act of 1924. Historians have long considered the 1948 Act of Congress allowing the admission of 250,000 displaced Europeans from WWII, and another 400,000 people after that, to be the first refugee legislation enacted by the U.S. government. Many who have re-discovered the Fort Ontario Emergency Refugee Shelter now consider it to be the true birthplace of U.S. Refugee Policy.

www.safehavenmuseum.com **SAFE HAVEN**

MUSEUM

Safe Haven Holocaust Refugee Shelter Museum is located a short walk or drive from Fort Ontario State Historic Site in Oswego, NY.

It occupies an original guartermaster building and is dedicated to keeping alive the stories of the nearly 1,000 European refugees who arrived as "guests" of President Franklin D. Roosevelt during the Holocaust of World War II.

The museum was completely renovated in 2020 and now contains an introduction movie, artifacts, state-of-the-art video screens and stations which tell the stories of the refugees from their beginnings in Europe to their struggles during Nazi occupation to their "rescue" at Fort Ontario leading to a life of freedom in America.

DIVING

Lake Ontario, Oswego County NY


swego County's waters offer many scuba diving opportunities, as some historians estimate there are over 160 shipwrecks off the county's coast in Lake Ontario and several more in Oneida Lake.

Ford Shoals is the site of at least five shipwrecks, including the New York State David W. Mills Submerged Cultural Preserve and Dive Site – the state's first official dive preserve in the Great Lakes. The 19th century cargo vessel slammed into the shoals on a foggy August day in 1919. Today, on a clear, calm day, the wreck can be seen from the water's surface.

Explore the wreck of the Mary Kay, which occurred in September 1988 when two 9-foot waves crashed over the tugboat's stern and filled the engine room, causing it to sink.

Learn about the 1993 wreck of the Harborfest Houseboat that lost its battle against 8-foot waves that had been kicked up by northwest winds.

Bring your gear and dive into the captivating histories of Oswego County's shipwrecks. Diving is possible May through October. May to early June and late summer are the best times to dive.



sanctuaries.noaa.gov/lake-ontario/ MARINE SANCTUARY

In April 2019, National Oceanic and Atmospheric Administration (NOAA) announced its intent to consider the designation of a new national marine sanctuary in the Great Lakes. With input from the public, stakeholders and New York State, it published a draft environmental impact statement and a draft management plan to support the proposed sanctuary in eastern Lake Ontario and the Thousand Island region of the St. Lawrence River.

With this designation, NOAA would manage, research, interpret and improve public access to a nationally significant collection of maritime heritage resources including historic shipwrecks. The proposed sanctuary would celebrate the area's unique marine history and provide a national stage for promoting tourism and recreation.

BIRDING

Various Locations, Oswego County NY

iverse woodland habitats, pristine wetlands and expansive shorelines make Oswego County an excellent year-round birding area. With five locations listed as "Important Bird Areas" with Audubon New York, a state office of the National Audubon Society, there are plenty of sites to spot a variety of bird species.

At Derby Hill Bird Observatory, migrating raptors, waterfowl and songbirds soar above the bluff overlooking the southeastern shore of Lake Ontario. Happy Valley Wildlife Management Area is a diverse habitat of ponds, fields and forests where birders can spot woodland birds, songbirds and some waterfowl and raptor species. Toad Harbor Swamp is a wetland area on the north shore of Oneida Lake where warblers, heron and waterfowl can be found.

Many bird species can be found along the Oswego River Canal, including the elusive osprey and bald eagle. Migratory waterfowl and gulls congregate in the Oswego Harbor and near the dams in Oswego, Minetto, Fulton and Phoenix.





36 Grand View Ave., Mexico NY DERBY HILL

OBSERVATORY

HELEN JAHN

One of the premiere hawk migration areas in the northeastern United States, Derby Hill Bird Observatory counts an average 40,000 raptors as they migrate northward each spring. Hawks, eagles and vultures are the main attraction, but impressive numbers of snow geese, redwinged blackbirds, common grackles, blue jays and Baltimore orioles can also be seen migrating here.

Sanctuary headquarters are located at the top of the hill on a bluff overlooking Lake Ontario. A series of trails run south from there – across fields, a swamp and woodlands. There is a boardwalk through the wet area and trails are open yearround.

For details, go to onondagaaudubon.com/derbyhill-bird-observatory/

CYCLING

Various Locations, Oswego County NY

ith quaint villages and farmlands, Oswego County is a great place to cycle and explore. From scenic touring along the Great Lakes Seaway Trail to fat tire biking in Winona State Forest or Great Bear Springs Recreation Area, riders enjoy on-and off-road biking across the county.

Road cycling includes touring, racing and commuting. A variety of cycling routes crisscross Oswego County, providing plenty of pedaling fun. Mountain and fat bike riding allow riders to enjoy a playground of winding trails. Oswego County offers hundreds of miles of trails for easy riding and challenging adventures. Cyclocross racing is a thrilling off-road contest, usually held in the fall. Courses are made up of grass, dirt, mud, sand (and sometimes snow!) with sharp turns, steep banks, hurdles, tree roots and other obstacles.

From colorful forest trails to scenic byways and overlooks to waterfront and urban paths to the historic Oswego Canal, cycle your way around Oswego County.

CYCLING RESOURCES

JOHN & JOHNS BIKE AND SKATE SHOP

202 W. Second St., Oswego 315.216.4849 facebook.com/johnandjohns

LEGACY BICYCLES

316 W. First St., Fulton 315.592.4537 facebook.com/ LegacyBicyclesFulton

MURDOCK'S BICYCLES AND SPORTS

177 W. First St., Oswego 315.342.6848 www.murdockssports.com

NYSBRA (NEW YORK STATE BICYCLE **RACING ASSOCIATION)**

Promotes and preserves all types of bicycle racing in New York State. nysbra.com

USA CYCLING

The national governing body for cycling in the United States. Usacycling.org 719.434.4200

IMBA (INTERNATIONAL MOUNTAIN **BICYCLING ASSOCIATION**)

Supports mountain bike riding, trail building, and advocacy. www.imba.com 303.545.9011

facebook.com/rideoswegocounty RIDE **OSWEGO COUNTY**

Established in 2010, Ride Oswego County was developed to bring cycling to all levels of riders and encourage healthy lifestyles through fitness, education, friendship and fun.

GOLF

ing fairways.

Whether you are new to the game or a seasoned pro, you'll find a course to match your skill level. Birdie on an easy par three, bogey on a challenging par five or head out to a driving range to work on your swing. Whatever your game, grab your clubs and head out for a relaxing round of golf - because it's always tee time in Oswego County.

Did you know that Oswego County is part of golf history? Oswego native George Franklin Grant had a passion for golf which led him to invent the wooden golf tee. Prior to this, golfers fashioned mounds of wet sand to elevate the ball. Grant received the world's first patent for the golf tee in 1899 and his creation continues to serve as a blueprint for today's wooden and plastic tees.

BATTLE ISLAND S

2150 NYS Rte. 4 315.593.3408 parks.ny.gov/go

CAUGHDENOY LI

344 Co. Rte 33. 315.676.4653 rjgrahamgolf.co

THE ELMS GOLF

2 Country Club 315.387.5297 theelmsgolfclu

EMERALD CREST

3989 NYS Rte. 3 315.593.1016 facebook.com

EVERGREEN HILL

285 Co. Rte. 20 315.216.4639 www.evergree

FIND YOUR ADVENTURE



Various Locations, Oswego County NY

swego County is home to some of the most picturesque and beloved golf courses and driving ranges in Central New York. Hit the links on one of the many courses that dot our landscape, featuring lush greens and beautiful views - from the tranquil water's edge to the scenic roll-

| STATE PARK | GLENNWOOD GOLF COURSE |
|-------------------|--------------------------------------------------|
| 3, Fulton | 694 Toad Harbor Rd., West Monroe |
| olf/5/ | 315.676.3114 facebook.com/GlennwoodGolfCourse |
| NKS GOLF COURSE | GREENVIEW COUNTRY CLUB |
| Central Square | 20 Whig Rd., West Monroe 315.668.2244 |
| om/caughdenoy | greenviewcountryclub.com |
| CLUB | STREAMSIDE RV PARK AND GOLF COURSE |
| Lane, Sandy Creek | 800 Co. Rte. 28, Pulaski 315.298.6887 |
| o.com/ | www.streamsidecg.com |
| GOLF COURSE | STONE CREEK GOLF CLUB |
| Fulton | 229 NYS Rte. 104A, Oswego 315.343.2996 |
| /EmeraldCrestGolf | stonecreekgolfoswegony.com |
| LS GOLF COURSE | TAMARACK GOLF CLUB |
| Oswego | 2021 Co. Rte. 1, Oswego 315.342.6614 |
| nhillsgolfbfc.com | www.golftamarack.com/ |
| | |

AGRITOURISM

OSWEGO COUNTY



inter, spring, summer or fall, Oswego County has it all! Sample local products from maple syrup and honey to berries, apples and pumpkins. At the end of the year, spruce up your holiday with an elegant fresh pine wreath. Farms across the county yield bountiful harvests throughout the year. You'll find plenty of u-pick farms and produce stands on rural roads and byways - even farmers' markets in nearly every community.

15.298.4204

Behling Orchards

15,963,7068

rannan Farm

315.593.0787

& Roadside Market

731 NYS Rte. 48, Fulton

114 Potter Rd., Mexico

| CHRISTMAS TREE FARMS | CHRISTMAS TREE FARMS | CREAMERY |
|---------------------------------------------------------------------------------------------|---------------------------------------------------------------------------------|-----------------------------------------------------------------------------------------|
| Austin Tree Farm 221 Baldwin Rd., Fulton 315.598.9794 | H & H Trees 1430 Co. Rte. 28, Pulaski 315.882.5814 | Comley's Country Creamery 103 Fraser Rd., Mexico 315.963.7172 |
| Beckwith Family Christmas Tree Station 189 Mill St., Hannibal 315.564.5479 | Hemlock Haven Tree Farm 460 Co. Rte. 22A, Sandy Creek 315.387.5553 | COMMUNITY-SUPPORTED AGRICULTURE (CSA) Grindstone Farm 780 Co. Rte. 28, Pulaski |
| Candee's Tree Farm 211 Hilltop Dr., Phoenix 315.657.6861 | Leonard's Evergreens 70 Dunham Rd., Hannibal 315.564.5798 | 315.298.4139 |
| Chengerian's Tree Land 84 Merritt Rd., Fulton | Molly Johns Farm 4239 NYS Rte. 69, Mexico 315.963.8660 | III Owens Rd., Fulton 315.602.6151 FARM STANDS AND MARKETS |
| 54 Merritt Kd., Fullon 315.678.2046 | Ontario Orchards 7735 NYS Rte. 104, Oswego 315.343.6328 | Appledale Orchards 5987 NYS Rte. 3, Mexico 315.963.3628 |
| Emerald Mist Tree Farm 1484 Rathburn Rd., Oswego 315.343.4799 | Spring Pond Farm 3439 U.S. Rte. 11, Mexico 315.963.7590 | Basciani Farms 379 Atkinson Rd., Pulaski |

Stargot Tree Farm

Stony Hill Acres

215.669.0224

280 Blythe Rd., Hannibal

685 NYS Rte. 264, Phoenix

315.409.9528 or 315.409.8117

Three Seasons Farm

15.298.6332

429 Drybridge Rd., Mexico

Goodman's Christmas Tree Farm at Liberty Acres 88 Church Rd., Phoenix 315.729.7071

Grace Farms 78 Gunther Rd., Central Square 315.668.1195

Granger's Christmas Tree Farm 80 Tubbs Rd., Mexico 315.963.3480

FARM STANDS AND MARKETS

Fowler's Farm Market 3576 NYS Rte.104, Hannibal 315.564.7592

Fruit Valley Orchard 507 Bunker Hill Rd., Oswego 315.342.3793

Godfrey's Last Stand 232 NYS Rte. 264, Phoenix 315.539.7291

Leon's Farm Market & Ashley Lynn Winery 4142 NYS Rte. 104, Mexico 315.963.3262

Diver B. Paine Greenhouses 125 S. Granby Rd., Fulton 15.592.2773

Ontario Orchards 735 NYS Rte. 104, Oswego 15.343.6328

Stoney Meadow Farm 29 Co. Rte. 63, Oswego 15.342.8058

Maple Help Stock Farm 207 Hurlbut Rd., Mexico 15.963.7558

IONEY PRODUCERS

Hives of Howard

315.591.4234

52 Singleton St., Oswego

Maple Hollow Farm 309 Co. Rte. 85, Hannibal 315.564.7133

Pondview Lodge 323 Stone Hill Rd., Williamstown 315.430.2004

Red Schoolhouse Maple 2437 Co. Rte. 4, Fulton 315.243.1024

Willow Creek Farm **Naple Syrup** 390 Lakeshore Rd., Fulton 315. 591.2308

Yardley Maple 524 Co. Rte. 64, Mexico 315.380.1416

Willow Creek Farm Maple Syrup 90 Lakeshore Rd., Fulton 315.591.2308

Appledale Orchards 987 NYS Rte. 3, Mexico 15.963.3628

U-PICK

Jacob the Beekeeper 98 McCloud Rd., West Monroe 315.877.8945

114 Potter Rd., Mexico 815.963.7068

Behling Orchards

MAPLE SYRUP PRODUCERS

Enwright Orchard 07 Co. Rte. 25, Oswego 315.561.1986

> **Fruit Valley Orchard** 507 Bunker Hill Rd., Oswego 315.342.3793

Godfrev's Last Stand 232 NYS Rte. 264, Phoenix 315.593.7291

Greco Family Farm & Orchard 297 W. Fifth S. Rd., Oswego 315.216.4180

Guppy's Berry Farm 512 Co. Rte. 26, West Monroe 315.625.7920

Stan's Berry Patch 208 Co. Rte. 84, West Monroe 315.668.7159

U-PICK

Incle Eric's U-Pick Organic Blueberries 31 Ward Dr., Parish 15.374.7761

Viltse Farms 34 Avery Rd., Constantia 15.623.9288

FARMERS' & ARTS MARKETS

Central Square Farmers' Market Cross Roads Park, State Route 49 June – August Saturdays and Sundays 9 a.m. – Dark

CNY Arts Center Community Arts Market 121 Cayuga St. une – September Saturdays 8 a.m.–12:30 p.m.

Fulton Farmers' Market Canalview Parking Lot, State Route 481 June – mid-October Saturdays 8 a.m. to noon

Hannibal Farmers' Market 96 Durbin Rd. Mid-June - October Saturdays, 8 a.m. - 1 p.m.

Oswego Farmers' Market West First St. June – mid-October Thursdays 4:30 – 8 p.m.

Pulaski Farmers' Market South Park, N. Jefferson Street une – September Fridays 4 – 8 p.m.

WINERIES, DISTILLERIES AND BREWERIES

6 Acres Farm Brewery 330 Johnson Rd., Mexico 315.806.2002

Leon's Farm Market & Ashley Lynn Winery 4142 NYS Rte. 104, Mexico 15.963.3262

Bella Fattoria Winery 180 Wiltsieville Rd., Hannibal 15.564.7506

Eleven Brewing Company at the Cellar Door 7 W. Cayuga St., Oswego 15. 216.6613

Eleven Brewing Company at LD's on the Lake 68 Co. Rte. 89, Oswego 15. 312.0114

Eleven Brewing Company at LD's on the River 1838 N. Jefferson St., Pulaski 315.509.4254

Grace Tyler Estate Winery 1180 NYS Rte. 49, Constantia 15.382.5830

unco Brewing Company 37 Cemetery Rd., Oswego 423.637.9748

Lock 1 Distillery 17 Culvert St., Phoenix 15.934.4376

MAKING FAMILY MEMORIES

WITH FOUR SEASONS of fun, Oswego County is a great

destination for a family vacation. Come play in our backyard!

For a real family adventure, check out Thunder Island Amusement Park in Fulton. The fun begins with go-karts and miniature golf, continues with a monster splash in the water park and wraps up with a fun zipline experience.

Head over to Breitbeck Park in Oswego for a full day of family fun. The park features paved trails, a playground, splash pad and ground sprays for hot summer days. Challenge the family in mini golf before relaxing around a firepit to watch a spectacular sunset.

Fire up the family competition and head over to AAA Paintball Park in Constantia to color the fields with fun. Explore a new activity at Axe Chuckers in Fulton. Open to all generations interested in trying this fun, safe and competitive sport. For another adrenaline rush, stop by Oswego's Skatepark at East Linear Park to work on your powerslide or double kickflip.

For indoor family fun, pick up a spare at Green Acres Lanes in Central Square, Lakeview Lanes in Fulton and Lighthouse Lanes in Oswego. Be on the lookout for the opening of the Splash Indoor Water Park Resort in Oswego. When the temperatures drop, grab your skates and head to an ice rink such as Crisafulli, Cullinan or SUNY Oswego in the Port City, Fulton Community Ice Arena or the Haldane Memorial Arena in Pulaski.

Explore the history of the Port City with your choice of walking tours. The Oswego Food and History Tour includes bites from local restaurants along with history tidbits, while the Oswego Haunted Tour provides spine-tingling, spooky fun. Kids can catch raindrops while ' learning how weather works. Children's Museum of Oswego Oswego NY 100

SHINEMAN PLANETARIUM

SUNY Oswego, 223 Shineman Hall, Oswego natalia.lewandowska@oswego.edu Weekly planetarium shows on the SUNY Oswego campus held September through May.

CHILDREN'S MUSEUM

7 W. Bridge St., Oswego 315.216.6387 cmoo.org A fun and innovative space for children of all ages to learn.

<u>LIGHTHOUSE BOAT TOURS</u>

41 Lake St., Oswego (Wright's Landing Marina) 315.342.0480 hlwmm.org Tour the Oswego West Pierhead Lighthouse weekends June through September.

MIDWAY DRIVE-IN THEATRE

2475 Co. Rte. 48, Fulton 315.343.0211 midwaydrivein.com Open on weekends from May through October with double and triple features.

<u>TRI-</u>R-KARTS SUPER GOLF

7352 NYS Rte. 3, Pulaski 315.298.7223 Family fun in Pulaski with go-karts, miniature golf, and ice cream.

YDGI BEAR'S JELLYSTONE MINI GOLF

601 Co. Rte. 16, Mexico 315.963.7096 jellystonecny.com Visit Jellystone for some fun in the summer sun with a round of mini golf.

<u>OTH</u>ER ATTRACTIONS

No matter the age or the season, we've got fun activities for everyone in the family – all year long! For a list of additional attractions, visit the official tourism website: **visitoswegocounty.com.**

BASK IN THE SUMMER SUN

OSWEGO COUNTY summers positively sparkle! Bright sunny days and warm weather offer the perfect opportunity to head to a local beach.

Forty-three miles of Lake Ontario shoreline, combined with the majority of the north shore of Oneida Lake – the largest lake located entirely within New York State – offer residents and visitors alike plenty of recreation opportunities on or near the water.

There are four major public beaches on these two lakes, and all have mostly white sandy beaches and picnic areas for people to enjoy a day of fun in the sun. See opposite page for details about Sandy Island Beach State Park in Sandy Creek, Selkirk Shores State Park in Richland, Mexico Point State Park in Mexico and David C. Webb Memorial Park at Taft Bay in Constantia.

With hundreds of smaller lakes, ponds and rivers, Oswego County has a multitude of aquatic outlets. Check out the Salmon River Reservoir which has a small sandy beach and boat launches. Deer Creek Marsh Wildlife Management Area provides a pebble shore for visitors to enjoy a hearty picnic or paddle on Great Lake Ontario.

Marinas on North Sandy Pond give boaters access to sandy beaches and water recreation, while those on Oneida Lake provide the opportunity to visit Frenchman's Island, a 26-acre landmass with a dock and an abandoned lighthouse. Formerly a New York State Park, the property is now maintained by NYSDEC.

In addition to various day beaches, many family-owned waterfront campgrounds also offer beach or water access. They include Ontario Shores RV Park in Richland, North Bay Campground in Fulton and Voda's Constantia Cove in Constantia.

Waterfront dining options also abound in Oswego County! Motor up to a dock at The Waterfront Tavern in Brewerton or Kyle's Wigwam Restaurant in Sandy Creek. Enjoy sunset dining at Rainbow Shores Restaurant in Richland or La Parrilla On The Water in Oswego.

 $To \ explore \ summertime \ adventures, \ go \ to \ visitoswego county.com/beaches.$

Building summer dreams with a bucket full of sand. Sandy Island Beach State Park Sandy Creek NY









MEXICO POINT PARK

Mexico Point Park in Mexico is the place to be for a quiet barbeque or throwing your line in the water and catching fish. Head out on one of the short hiking trails and cool off with a swim in Lake Ontario. This beautiful nature park is also home to Spy Island, the final resting place for Silas Town, American spy and Revolutionary War hero, and Casey's Cottage, a former carriage that has been restored in the medieval style and is listed on New York State's Haunted History Trail.

SANDY ISLAND BEACH STATE

Part of the Eastern Lake Ontario Dune and Wetland System, Sandy Island Beach State Park in Sandy Creek has walkovers and viewing platforms to protect this delicate ecosystem while providing visitors an opportunity to take photos with the lakeshore as a backdrop. The upper plateau has shaded grass sites with individual barbeque grills, as well as a pavilion and community room for hosting small events. Meanwhile the white sandy beach is a prime location for fun in the sun – just don't forget the sunscreen!

SELKIRK SHORES STATE

Located on the shores of Great Lake Ontario, Selkirk Shores State Park in Pulaski offers a great opportunity to explore the great outdoors – from water to woodlands! Cool off with a swim in the lake, fish off the great concrete pier or relax on the beach on a warm summer day. The park's trail system features numerous easy paths for a quick hike and there are ballfields available for a fun-filled day of games and play. Make it a real family adventure by staying in the well-kept campgrounds.

DAVID C. WEBB MEMORIAL PARK AT TAFT BAY

Dip your toes in the sand at the David C. Webb Memorial Park at Taft Bay in Constantia. Located on the north shore of Oneida Lake, this park offers the perfect opportunity to cool off with a swim and relax on its white sandy beach. There is a bathhouse on site and pavilions for hosting small events. A family-friendly destination, the park also offers a playground, volleyball net, sporting courts and barbeque grills for a full day of fun in the sun!

CAMP UNDER THE STARS

OSWEGO COUNTY is home to over 30 public, private and New York State campgrounds with amenities to please any camper. From peaceful tranquility to fun family activities, you'll find a campground to suit your taste.

With thousands of camping sites to choose from, you simply have to decide if you want a spacious RV site to enjoy all the comforts of home or a rustic wilderness setting to set up your tent. Maybe you want something in-between – a rustic cabin, cozy cottage or park-model trailer with water access and modern conveniences.

Whether you're camping by the water, in the woods or near the fairway, you'll find hometown hospitality at our family-friendly camp-grounds.

Camping is "s'more" fun with the whole family! Yogi Bear's Jellystone Park Mexico NY





THE GREAT **OUTDOORS**

WITH THOUSANDS of acres of state forests and wildlife manage-

ment areas, Oswego County is rich in natural beauty. These, combined with several nature parks and environmental education centers, offer an array of recreational opportunities in every season for outdoor enthusiasts.

Few areas in the Northeast offer the quality and diversity of fishing found in Oswego County. From trolling on Lake Ontario for trophy salmon, trout and walleye to fly-fishing for wild brook trout, the angling opportunities available here are unmatched. Ice fishing, fly-fishing, seasonal charter and drift boat tours make fishing a year-round thrill in our waters.

Dozens of wildlife viewing areas dotted across the county offer you the perfect birding spot. Visit Derby Hill Bird Observatory in Mexico - a prime location in the U.S. for hawk watching during the spring migration.

Come summer, watch a bald eagle glide over the horizon, sail your boat against the orange glow of the sunset and paddle the rippling river or serene pond waters.

Winter is no exception for outdoor recreation in Oswego County. With the highest recorded snowfall east of the Rocky Mountains, the Tug Hill region offers exceptional conditions for exploring the great outdoors. Put on your snowshoes or cross-country skis and embark on a back country journey through the snow-covered wilderness. Warm up your snowmobile and head for the many trails intertwined throughout the county. Ice climbers head out to Salmon River Falls for a real adrenaline rush.

Lakes, rivers ponds, forests, trails and open hills are just some of what nature has to offer here. With such dynamic geography, Oswego County is an outdoor enthusiasts' dream!

Oswego, NY 13126

315-342-0646


300 E. Albany Street

www.oswegospeedway.com

www.superdirtweek.com



Paradise found. **Camp Zerbe** Williamstown NY





TOP PICKS: HIDDEN GEMS TUG HILL PLATEAU

The Tug Hill region boasts many opportunities for outdoor activities. Oswego County Nature Park at Camp Zerbe has trails to Lake Lorraine, a scenic kettle hole lake formation, along with educational displays about local wildlife. Klondike State Forest is a great location for hunting, fishing and wildlife viewing.

ONEIDA LAKE'S SHRE

Oneida Lake is the largest lake located wholly within New York State and most of its waters are part of Oswego County. Head to the lake for a day of fishing and enjoy dinner at one of its lakeside eateries. Learn more about the area's history by visiting the Fort Brewerton Historical Society.

LAKE ONTARIO SHORELINE

Spend a summer day swimming at one of our pristine beaches or reel in a real fish story at one of the dozens of angling spots available along the shore. End the day by relaxing in front of a breath-taking sunset as it paints the horizon of Great Lake Ontario with incredible colors.

SALMON RIVER CORRIDOR

Well-known for fishing, other activities abound here. Book a stay at the Salmon River Lighthouse, one of the few lighthouses on the Great Lakes that offer accommodations. Enjoy a nature walk on the Riverside Trail, which runs along the Salmon River in Pulaski, Ice climbers can head out to Salmon River Falls for a frozen adventure.

OSWEGO RIVER

The communities along the Oswego River are filled with activities for all to enjoy. Riverside dining offers amazing views from Phoenix to Fulton to Oswego. Enjoy a concert in the park, a leisurely stroll along the river or browse various shops for unique goods.

visittughill.com TUG HILL **REGIONAL GUIDE**

The free Tug Hill Recreation Guide highlights the area to visitors and promotes recreation on and around the Tua Hill Plateau. It is the work of a partnership between the 1,000 Islands International Tourism Council, Lewis County Chamber of Commerce, Oswego County Tourism, Oneida County Tourism, the Tug Hill Commission and the Tug Hill Tomorrow Land Trust.

Nestled between Great Lake Ontario and the Adirondack Park, the Tug Hill region provides the perfect playground for year-round outdoor recreation. Thanks to lake effect snow, the area is popular for snowmobiling, cross-country skiing and snowshoeing. During the warmer seasons, it's a great place for hiking, kayaking and exploring its wilds.

For a free guide, go to www. visittughill.com



WWW.dec.ny.gov/outdoor/7792.html RECREATIONAL ACTIVITIES BY STATE DEC LANDS

rench explorer Samuel de Champlain described Oswego County's landscape as "a very pleasing and fine country, watered by numerous small streams, two small rivers which empty into said lake [Ontario] and a number of ponds and prairies.." His description still holds true four centuries later.

Explore our great outdoors with these activities. Go to www.dec.ny.gov for more information about the state's Motorized Access Program for People with Disabilities. NYSDEC primitive camping regulations apply and snowmobile access is restricted to town roads in most Wildlife Management Areas (WMAs). For an interactive trail map, go to www.visitoswegocounty.com.

| DEC LANDS | ACCESSIBLE RECREATION | HUNTING & TRAPPING | FISHING | CROSS COUNTRY SKIING & SNOWSHOEING | HIKING | PRIMITIVE CAMPING | CAR TOP BOAT LAUNCH | SNOWMOBILING | ACREAGE |
|------------------------------------|--------------------------|-----------------------|---------|------------------------------------------|--------|----------------------|---------------------------|--------------|---------|
| Altmar State Forest | | x | x | | | х | | х | 926 |
| Battle Hill State Forest | | x | x | | | х | | х | 1738 |
| Chateaugay State Forest | | x | x | х | х | x | | х | 4014 |
| Curtiss Gale WMA | | | x | | | | | | 46 |
| Deer Creek Marsh WMA | X | x | x | | x | | x | | 1771 |
| Hall Island State Forest | | x | x | х | x | х | x | х | 2079 |
| Happy Valley WMA | | х | x | | x | | х | х | 8898 |
| Kasoag State Forest | X | х | x | х | х | х | | | 1057 |
| Klondike State Forest | X | x | x | х | x | х | | | 875 |
| Little John WMA | | х | x | | | | | х | 7918 |
| Lower Salmon River State Forest | | х | x | | x | | x | | 1700 |
| O'Hara State Forest | x | x | x | х | х | х | | х | 1402 |
| Orton Hollow State Forest | X | х | x | | | X | | | 507 |
| Salmon River Falls Unique Area | x | | x | x | x | | | | 112 |
| Salmon River State Forest | | x | x | х | x | x | | х | 2763 |
| Sandy Creek State Forest | | x | x | | | х | | | 538 |
| Stave Mill State Forest | | х | x | x | x | x | | | 3127 |
| Stone Hill State Forest | x | x | х | x | х | х | | x | 1025 |
| Three Mile Bay WMA | | х | x | | | | x | | 3966 |
| Trout Brook State Forest | | х | x | | | х | | | 622 |
| West Osceola State Forest | | х | x | х | x | х | | х | 1900 |
| Winona State Forest | X | х | | х | x | х | | х | 9233 |

ALTMAR STATE FOREST

Altmar State Forest encompasses 926 acres of land. Enjoy hunting, trapping, fishing, hiking and snowmobiling within the rustic environment of this property. Primitive camping is allowed. Two snowmobile trails in the forest cover just over a mile. With a dense, wild and relatively undisturbed landscape, the forest provides an excellent habitat for many different species of plants and animals.

BATTLE HILL STATE FOREST

Battle Hill State Forest is made up of 1, 738 acres best suited for hunting, fishing, trapping and nature viewing. Primitive camping is allowed, but there are no trails or amenities. The Mad River and the north branch of the Salmon River wind through the forest providing good fishing opportunities along the riverbanks. This densely wooded forest offers the perfect cover for many game species.

CHATEAUGAY STATE FOREST

Chateaugay State Forest covers an area of 4,014 acres on the edge of the Tug Hill Plateau. Eight miles of marked trails offer opportunities for hiking, snowshoeing and cross-country skiing. Please note that the trails are not maintained or groomed. Orwell and Pekin brooks offer excellent fishing opportunities and primitive camping is allowed.



CURTISS GALE WMA

Curtis Gale Wildlife Management Area (WMA) covers 46.3 acres and lies between the eastern side of the Oswego River and County Route 57. The property was donated to the NYSDEC and deed restrictions do not allow hunting, trapping or tree cutting on the land. The primary focus of a WMA is to manage wildlife, its habitat and associated recreation.

DEER CREEK MARSH WMA

Deer Creek WMA's 1,771 acreage is a combination of various wetlands that includes a bog and cattails and an extensive barrier beach and stand dune system. This prominent feature separates and protects the marshland from the effects of Great Lake Ontario. The primary focus of a WMA is to manage wildlife, its habitat and associated recreation.

HALL ISLAND STATE FOREST

Hall Island State Forest encompasses 2,079 acres along the south shore of the Salmon River Reservoir. Fourteen miles of trails cross-cross the property from east to west, making it great for hiking and snowmobiling. It's also a great location for hunting, fishing and camping.

> Get back to nature on the edge of the Tug Hill Plateau. Chateaugay State Forest Orwell NY

HAPPY VALLEY WMA

Happy Valley WMA is 8,898 acres of outdoor adventure. While reforestation and past farming activity changed much of the original forest, its terrain remains generally flat, making it a haven for hiking and biking. And, with an average yearly snowfall of 125 inches, snowshoeing and cross-country skiing are a must!

Town roads provide good access to ample populations of waterfowl, white-tailed deer and a various small game species. Be sure to follow all NYSDEC regulations while enjoying these robust hunting and trapping grounds. Other popular activities include paddling and fishing in Mosher, Whitney and Long ponds. The primary focus of a WMA is to manage wildlife, its habitat and associated recreation.

KASOAG STATE FOREST

Kasoag State Forest is a 1,057-acre remote woodland dotted with eskers – steep ridges left behind by glaciers. Enjoy birding, fishing, hiking, hunting, trapping, snowshoeing and cross-country skiing. Primitive camping is allowed. There is a partial trail that allows people with mobility impairments motorized access with the required permit.

KLONDIKE STATE FOREST

Klondike State Forest is made up of 875 acres of diverse landscape for fishing, hunting, trapping and nature viewing. Primitive camping is also allowed and a multi-purpose trail is perfect for a summer hike or snowshoeing and cross-country skiing when the snow falls. It also allows people with mobility impairments motorized access with the required permit.

LITTLE JOHN WMA

Little John WMA is 7,918 acres on the northwest slope of the Tug Hill Plateau. It's rolling topography has narrow swampy areas, small depressions and less than 200 acres of open fields and ponds. Fishing, hunting, trapping and wildlife viewing are all enjoyed here. The primary focus of a WMA is to manage wildlife, its habitat and associated recreation.

LOWER SALMON RIVER STATE FOREST

The Lower Salmon River State Forest is 1,700 acres of land recently acquired by the NYSDEC from a settlement agreement with the local power company. The transfer of this property, located adjacent to the Lower Salmon River, ensures the protection and public access of this pristine natural resource. Recreational activities enjoyed here include fishing, hunting, trapping, hiking, paddling and wildlife viewing.

O'HARA STATE FOREST

O'Hara State Forest is 1,402 acres perfect for hunting, trapping and fishing. Come winter, enjoy snowshoeing, cross-country skiing and snowmobiling. Primitive camping is allowed and there is a partial hiking trail which is seasonally maintained. It also allows people with mobility impairments motorized access with the required permit.

ORTON HOLLOW STATE FOREST

Orton Hollow State Forest is made up of just 507 acres, but this rugged and rustic land is a good place for fishing, hunting, trapping and wildlife viewing. Primitive camping is allowed. There is a single short trail that allows people with mobility impairments motorized access with the required permit.

SALMON RIVER FALLS UNIQUE AREA

Salmon River Falls Unique Area's 112 acres includes a 110-foot waterfall, a scenic gorge area and a trail network. The accessible Upper Falls Trail features two overlook areas. The strenuous Gorge Trail is a series of switchbacks down the steep cliff face to the gorge. Winter activities include snowshoeing and crosscountry skiing. Registration is required for ice climbing.

SALMON RIVER STATE FOREST

Salmon River State Forest's 2,763 acres is referred to as "Little America" for its carefully preserved natural beauty. An abundance of wildlife provides fishing, hunting and trapping opportunities. Other activities include hiking and wildlife viewing as well as snowshoeing, cross-country skiing and snowmobiling come winter. Primitive camping is also allowed.

SANDY CREEK STATE FOREST

Sandy Creek State Forest encompasses 538 acres of remote wilderness on the edge of the Tug Hill Plateau. Hunting, trapping and wildlife viewing are all popular activities here. Primitive camping is allowed and, while there are no designated recreation trails in this forest, there is a fishing access site with parking on Cummings Road.

STAVE MILL STATE FOREST

Stave Mill Forest is made up of 3,127 acres of dense woodlands. Outdoor enthusiasts can enjoy hunting, trapping and wildlife viewing. Hiking and primitive camping are allowed, although there are no designated recreation trails. Kenny Brook provides excellent fishing and a picturesque backdrop for a picnic. Winter activities include snowshoeing and cross-country skiing. Calling on wild birds this crisp fall morning. Deer Creek Marsh WMA Richland NY



STONE HILL STATE FOREST

Stone Hill State Forest's 1,025 acres of primitive woodland is ideal for hunting and trapping. Fishing and primitive camping are both allowed and winter recreation includes snowshoeing, cross-country skiing and snowmobiling. There is a half-mile hiking trail that allows people with mobility impairments motorized access with the required permit.

THREE MILE BAY WMA

Three Mile Bay WMA is 3,966 acres located just north of Oneida Lake. Phillips Point provides fishing access to the lake and hunting and trapping are permitted here. It is a state designated bird conservation area thanks to its abundance of spring migrating waterfowl. The primary focus of a WMA is to manage wildlife, its habitat and associated recreation.

TROUT BROOK STATE FOREST

Trout Brook State Forest is made up of 622 acres of secluded and scenic woodlands. Hunting, trapping and wildlife viewing are all popular activities here. Its namesake Trout Brook winds along the western edge of the property. There are no trails in this forest, but primitive camping is allowed.

WEST OSCEOLA STATE FOREST

West Osceola State Forest is comprised of 1,900 acres of remote, primitive woodland for fishing, hunting, trapping and wildlife viewing. Primitive camping is allowed. While there are no designated trails, hiking is permitted on the property. Snowshoeing and crosscountry skiing provide great winter fun and a local snowmobile trail passes through the area.

WINONA STATE FOREST REC AREA

Winona Forest Recreation Area encompasses 9,233 acres across northern Oswego and southern Jefferson counties. It boasts over 30 miles of cross-country ski trails, nearly nine miles of snowmobile trails – some designated NYS Snowmobile Corridor Trails – and plenty of public access with almost 10 miles of roads and four parking lots.

In close proximity to the Tug Hill Plateau, the forest is renowned for its annual snowfall and home to several winter events and competitions. In addition to snowshoeing, cross-country skiing and snowmobiling, the park also welcomes fat bike riders, hikers and horseback riders. Primitive camping is allowed on three designated campsites on Bargy Road. Hunting and trapping is also permitted here.

For details, go to www.winonaforest.com







POPULAR WINTER SPOTS WINDNA FOREST REC.

Winona State Forest recreation area is a winter playland! Record snowfalls lay the base for impeccably groomed trails for crosscountry skiing, snowshoeing, fat bike riding and snowmobiling. Home to a variety of races, including SnoFatShu – the first snowshoe/fat bike duathlon of its kind in the U.S.

GREAT BEAR REEA

This pristine area between Phoenix and Fulton is on the east bank of the Oswego River and features a network of trails and an old canal lock. With plenty of lake effect snow, cross-country skiing and snowshoeing are great fun at Great Bear Recreation Area. Trails are not groomed, so outdoor adventurers are advised to proceed with caution.

HAPPY VALLEY WMA

Happy Valley WMA offers ideal canoeing and kayaking opportunities, plus some excellent fishing. There are also multiple hiking trails located throughout the area. Other activities to enjoy include hunting, trapping and nature viewing - as well as snowshoeing and cross-country skiing in the winter months.

RICE CREEK FIELD STATION

No matter the season, there's always a reason to visit Rice Creek Field Station. Dedicated to research and education, the facility and grounds are open yearround to the general public free of charge. Guided nature walks are held twice monthly throughout the year and junior naturalist walks are held monthly.

OTHER LOCATIONS

Oswego County Nature Park at Camp Zerbe offers two half-mile trails for pedestrians only and hosts a children's day camp during the summer.

The Amboy 4-H Environmental Education Center has three miles of marked hiking trails, which are also used for snowshoeing and cross-country skiing.

visitoswegocounty.com WINTER TRAILS REPORT

Before you grab your snowshoes and cross-country skis – or warm up your snowmobile – check out the Oswego County Winter Trails Report for updates on your favorite trails.

Oswego County Tourism collects and posts trail conditions and weather predictions from local snowmobile clubs and frequently used winter recreation areas.

Go to www.visitoswegocounty.

com and click on the winter trails report for a complete trails report without having to visit each individual club or venue website.

To hear the winter trails report, call 1.800.248.4FUN (4386) and press 3.

FRESH POWDER IN THE **SNOWBELT**

RENOWNED as a winter wonderland, Oswego County is the perfect destination for snowmobilers to enjoy the season. The fun begins after the close of big game hunting season – which typically starts in early December – and continues through March, sometimes even into April!

Thanks to lake effect snow coming off Great Lake Ontario, the average snowfall around the Tug Hill Plateau area is over 180 inches - yes, that's 15 feet! This weather phenomenon occurs when cold winter winds come down from the north and cross over the warmer waters of the Great Lakes, creating localized snow bands which drop fresh powder over the region.

All that snow offers plenty of coverage for Oswego County's extensive trail network which includes roughly 400 miles of official snowmobile trails. Of these, 245 are designated as Class A Corridor Trails - major travel routes connecting to over 10,000 miles of trails across the state and providing access to popular destinations, services and businesses. With well over a dozen trail heads and parking areas, visitors will find easy trail access to this network.

This network offers plenty of options for trail rides, from quick jaunts to longrange runs. A mix of long, wide straightaways and rolling curves, trails wind through snow covered forests and around frozen ponds to offer riders a peaceful getaway. From the wild backcountry to groomed routes, everywhere you look the scenery is nothing short of incredible.

Trails are maintained by dedicated volunteers from area snowmobile clubs who work year-round to ensure a safe and enjoyable experience for all riders. They groom the trails, remove obstacles and debris, post signs and make necessary repairs. They publish a trail map every year highlighting local services and businesses and plan community events, giving people the opportunity to learn more about the sport.

Riders can help ensure trail safety by wearing NYSDOT-rated or SNELL-certified helmets, following trail rules and best practices. Know your signals and relay them to other sledders. Observe signage and safe speeds. Respect wildlife and other trail users.

Snowmobiles must be registered and insured to operate on public and private property. Visitors who register their sleds in their home state can use the "New York State Registration for Out-of-State" service to get a 15-day registration they can use immediately. Don't forget the state's Free Snowmobile Weekend, held annually the first full weekend of March. Snowmobile registrations are waived for Canadian and out-of-state riders during those two days; however, sleds still must be registered in the home state.

Whether it's for a day or a season, warm up your sled and take to the trails in Oswego County this winter.

See p. 40 for a list of public lands that allow snowmobiling.



BECOME A MEMBER TODAY!

he Oswego County Snowmobile Association is a strong partner in promoting snowmobiling. Comprised of 10 clubs, the group advocates for the sport while supporting local communities. Its membership is made up of volunteers and supporters who contribute to ensure that riders have a fun and safe snowmobiling experience in Oswego County. Show your support by joining one of these clubs. Your membership will help maintain trails and continue other activities that highlight the importance of snowmobiling in Oswego County.

OSWEGO SNOWMOE CLUBS

OSWEGO COUNTY SNOWMOBILE ASSOCIATION

4971 Co. Rte. 17, Redfield, 13437 108 Baum Rd., Hastings, 13076 315.964.2561

FULTON AREA SNOW TRAVELERS, INC.

P.O. Box 434, Phoenix, 13135 315.727.5257 fastsnowclub.org

KASOAG TRAILBLAZERS

P.O. Box 164, Williamstown, 13493 315.420.8931 www.kasoagtrailblazers.net

MEXICO TRAIL RIDERS. INC.

P.O. Box 564, Mexico, 13114 315.593.5297 www.mexicotrailriders.com

PULASKI-BOYLSTON SNOWMOBILE CLUB

5001 N. Jefferson St., Pulaski, 13142 315.298.3522 pbsnowmobile.club

TRAIL STEWARDS

| :01 | JNT | Y |
|------|-----|---|
| SILI | E | |

REDFIELD **SNOWMOBILE ASSOCIATION**

752 Co. Rte. 17, Redfield, 13437 315.599.7762 redfieldsnow.com

SNOW OWLS OF CICERO AND CLAY

P.O. Box 278, Clay, 13041 315.699.8344 www.snowowlsinc.com

SQUARE VALLEY TRAIL BLAZERS

P.O. Box 846, Central Sauare, 13036 315.668.9945 squarevalley.net

STERLING TRAIL TAMERS

P.O. Box 155, Sterling, 13156 315.591.1156 sterlingtrailtamers.blogspot.com

VANDERBILT **SNOWMOBILE CLUB**

P.O. Box 332, Constantia, 13044 315.466.6830 vanderbiltsnowmobileclub.com

WINONA FOREST **RECREATION ASSOCIATION**

P.O. Box 26, Pulaski, 13142 315.657.3480 winonaforest.com

GEAR UP & RIDE ATV & MOTOCROSS

ENJOY A "down and dirty" outdoor adventure on ATV/UTV trails and motocross racetracks in Oswego County.

Two ATV clubs maintain over 100 miles of trails to ensure fun, safe riding for everyone and maintain environmentally-sound trail networks. Trails run through forests, fields and mud bog areas, over bridges and small hills and along old railroad beds. Whether following a flat, easy path or a more challenging and invigorating trail, each ride is a scenic adventure.

In northern Oswego County, club trails, picnic areas and camping sites are open to members only. Individual and family memberships are available, as are day passes for riding in September. Southwestern trails cross both public and private lands and club membership is strongly encouraged. A trail map is provided with each single and family membership.

Joining a club is a great way to meet other riders and learn more about this fun, family-friendly activity. To sign up or find out about club events and activities, see the opposite page for contact information. Please note that all ATVs and UTVs must be registered and insured to use the trail system. Out-of-state papers are honored.

Amp up the adventure with competitive racing or professional training on a prime motocross track. A physically demanding and mentally challenging sport, motocross sends riders over rough terrain with hills, jumps and other obstacles for them to navigate. No two courses are alike and Oswego County is home to two racetracks and a training course.

Whether you prefer motoring through the great outdoors on an ATV or UTV, or the thrill of twowheeled racing excitement on a challenging obstacle course, Oswego County is a great place to ride. Getting "down and dirty" in the berm. berm. Thornwood MX Williamstown NY

<u>oswego</u> county atv club

P.O. Box 55, Altmar 315.298.3312

oswegocountyatv.org

Club has over 100 miles of ATV/UTV trails in northern Oswego County open to members only. Single and family memberships are available as well as day passes in September. Members work to maintain environmentally sound trails.

<u>DSWEGD</u> VALLEY ATV CLUB

P.O. Box 153, Hannibal 315.297.3374

oswegovalleyatvclub.com

Club offers 38 miles of ATV/UTV trails in southwest Oswego County with old railroad bed trails that are part of the National Rails-to-Trails System. Machines must be registered and insured. Single and family membership packages available.

THORNWOOD MX

1108 Stone Hill Rd., Williamstown 315.420.9613

thornwoodmx.com

All skill levels are welcome to compete on this 0.8 mile-motocross racetrack. Upstate Motocross races are scheduled one Sunday a month, May through August, with a final race in October. The track is open to racers and spectators for a fee.

MOTOMASTERS MX

3098 NYS Rte. 11, Mapleview 315.668.7195

facebook.com/motomasters.mx

At just over a mile, this natural terrain motocross racetrack welcomes all riders. Monthly races are scheduled April through July, with a vintage weekend in August and final race in September. The track is open to racers and spectators for a fee.

THE COMPOUND MX

371 S. Granby Rd., Fulton 315.529.9708

thecompoundmx.com

Motocross training facility gives riders an authentic practice experience. Its track is both challenging for experienced riders and forgiving for beginners learning their craft. Open Wednesday through Saturday, riders can enjoy a fun ride, take private lessons or join a season-long training program.

START YOUR ENGINE

FROM DIRT TO ASHPALT, oval tracks to obstacle

courses, Oswego County is home to heart-pounding racing action!

The green flag flies on Friday nights at the 1/3-mile dirt track at Brewerton Speedway. The "D-shaped Demon" roars to life with big blocks, Sportsman, Mod Lite and four-cylinder Super Stock cars on the racing schedule from May through October. Each year, the season closes with Hurricane Harvey – a NAPA Super DIRT Week special race.

Head over to Fulton Speedway on Saturday nights for more dirt track fun. The 3/8-mile track features big block modified, Sportsman, novice Sportsman and RUSH late models April through September. The season wraps up with the annual \$20,000-to-win Milton CAT Outlaw 200 at the end of September.

If asphalt drives your need for speed, head to Oswego Speedway's "Steel Palace." Small block, 350 and big block supermodifieds take to the 5/8-mile track May through September. Asphalt season ends Labor Day weekend with the annual Budweiser International Classic. The event features supermodifieds, asphalt modifieds from the Whelan tour and Super Stocks vying for the checkered flag and the title of Classic champion.

In October, Oswego Speedway transforms from the "Steel Palace" to the "Clay Palace" for "racing's biggest party" – NAPA Super DIRT Week! The week-long event draws thousands of fans and hundreds of competitors to Oswego for high-stakes, high-banks racing. Drivers lay it all on the line for the 200-lap finale on the Sunday afternoon of DIRT week.

Racing in Oswego County includes go-karts, microds and quarter midget cars. Youth racers take off at the Oswego County Quarter Midget Club, known as the "Claytona," where races are scheduled Sundays, April through October. Many have risen through the quarter midget ranks to have successful racing careers at larger area racetracks. Go-kart racing heats up at Oswego Kartway, known as "The Bull Ring." Located behind Oswego Speedway, go-karts tear round the track Friday evenings from spring to early fall.

For two-wheeled racing action, go to p. 48-49 to learn about motocross in Oswego County. We are home to two racecourses, one in Williamstown and another in Mapleview, along with a professional training facility in Fulton.

Whether it features two or four wheels, Oswego County's tracks have something for motorsports competitors and fans alike.



BREWERTON SPEEDWAY

60 U.S. Rte. 11, Central Square 315.668.6906

www.brewertonspeedway.com Weekly dirt track racing on the "D-Shaped Demon" each Friday, May through October.

FULTON SPEEDWAY

1603 Co. Rte. 57, Fulton 315.593.6531

www.fultonspeedway.com

Saturday night racing on the 3/8-mile dirt track, April through September.

<u>oswego</u> speedway

300 E. Albany St., Oswego 315.342.0646

www.oswegospeedway.com

350, small block and big block supermodifieds tear up the asphalt every Saturday, May through September.

QUARTER MIDGET CLUB

60 Howard Rd., Fulton 315.559.0750

facebook.com/oswego.qmc.1 Quarter midget track for youth racers. Sunday races April through October.

<u>oswego</u> kartway

300 E. Albany St., Oswego (off City Line Road) 315.342.0646

www.oswegospeedway.com Several competitive go-kart classes race every Friday from spring to fall.



SUPER DIRT WEEK

Oswego NY

he famed "Steel Palace" at Oswego Speedway transforms into the "Clay Palace" for NAPA Super DIRT week, "racing's biggest party!" Fans and competitors from three countries and 18 states flock to Oswego County for a full week of racing excitement.

Practice and qualifying races start things off early in the week as racers head to local tracks, such as Brewerton Speedway, where they'll earn the last guaranteed spots for the weekend's big races.

The excitement ramps up on Friday when the cars take to the clay track for the final three days of heart-pounding action. The grand finale is the 200-lap, \$50,000-to-win race on Sunday afternoon. For a different view, make your way to the back grandstand area to see working pit areas for each racing team.

The grounds of Oswego Speedway welcome the community of campers, haulers, race fans and competitors that follow the event. With food venues, entertainment and parties going into the evening, there are plenty of fun activities for race fans when the track cools off.





superdirtweek.com **DIRT WEEK** PARADE

As excitement builds for Super DIRT Week, the fun begins for spectators and race fans with a parade of race cars through the city of Oswego. On Wednesday, cars run from Oswego Speedway and take a lap through the city before winding their way back toward the track – delighting hundreds of community members lining the area streets.

For more information about "Popular Events" see p.10-13.

OUTLAW RACING

Fulton NY

ulton Speedway hosts its annual extravaganza of speed, the Milton CAT Outlaw Weekend at the end of September. Considered one of the crown jewels in DIRT racing, the event draws many of the top names in the sport to battle over the title of Outlaw champion.

The multi-day event brings around 250 race teams from all over the Northeast to compete in seven different racing divisions. The weekend culminates with the \$20,000-to-win Milton CAT Outlaw 200 and Industrial Tire of CNY Sportsman Shootout - a 50-lap special.

Held the weekend before NAPA Super DIRT Week, the Outlaw 200 is considered its unofficial kick-off event. Hundreds of campers and many of the participating race teams make the short trek from Fulton to Oswego after Outlaw Weekend to follow "racing's biggest party!"

One of the last remaining 200-lap modified feature events, Outlaw Weekend is one of the Northeast's most popular events for racing fans.



Dirt Track Racing FULTON & **BREWERTON**

Fulton Speedway and Brewerton Speedway highlight dirt track racing at its finest in Oswego County. Experience ground-thumping excitement as engines roar to life and cars slide around turns kicking dirt up into the stands – making fans truly part of the race.

Brewerton's "D-Shaped Demon" welcomes drivers and fans Friday nights May through October, while Fulton Speedway hosts races Saturday nights April through September.

HOOKED ON ADVENTURE

OSWEGO COUNTY is the place to fish all year long! Well known for the annual Salmon Run in the fall season, Oswego County offers a host of other fisheries that pick up when the run is over. Winter weather brings on steelhead and ice fishing. Offering several areas of thick ice, Oneida Lake and Sandy Pond are ideal locations for safe ice fishing.

After a long, cold winter in the depths of Lake Ontario, brown trout are on the move. The action heats up in the southeast corner known as Mexico Bay where the water is shallow and quick to warm. This attracts bait fish which, in turn, attract the big browns and other game fish – making it a great spot to reel in a premium spring catch.

Come summer, thousands of anglers flock Oswego County for incredible and diverse fishing experiences. Lake Ontario holds healthy populations of Chinook and coho salmon, brown trout, lake trout, rainbow trout and the elusive Atlantic salmon. In addition, large and small mouth bass can be caught along the Oswego River, while other Lake Ontario tributaries yield ample walleye, Northern pike, carp and brown trout. Oneida Lake is well known for its incredible walleye, yellow perch and bass fishing opportunities.

With more than 50 licensed charter captains and river guides operating out of marinas and boat launches in Oswego County's waters, there is no shortage of expertise to help novice anglers reel in a real fish story.

See p. 62-63 for a list of marinas & boat launches.

A bird's-eye view of drift boat in the hallowed"Bovines" Salmon River Altmar NY

BOSWEGOCOUNTYTOURISM

Charter Fishing

FAMILY CHARTER Fishing

Fishing is for everyone – kids, parents, grandparents! Whether fishing for the first time or a lifetime – get the whole family together for a charter fishing trip. Although some charter captains prefer children to be 12 years or older to board, many will allow kids as young as 6 to join this incredible experience. Check with the charter captain for rules specific to their vessel.

What to bring:

- Drinking water (hydration is critical!)
- Sunscreen and a hat
- Sunglasses or protective eyewear
- Motion sickness prevention aids
- Jacket or sweatshirt (it's windy on the water!)
- Fishing license for anyone 16 years or older
- Snacks
- A cooler to take home your catch

SALMON RIVER

Pulaski, Altmar, Orwell, Redfield, NY

ffering some of the best sportfishing in the country, the Salmon River stretches 17 miles from the Lighthouse Hill Reservoir in Altmar to Port Ontario where it empties into Great Lake Ontario. Twelve miles of public fishing rights along the river invite anglers the world over to test their skills against this mighty fishery.

Anglers reel in Chinook and coho salmon, steelhead, brown trout, Atlantic salmon as well as small and large mouth bass. Averaging 10 to 15 pounds, Chinook salmon caught here are large, aggressive fighters and pose a challenge to anglers who dare to drop a line.

This recreational fishery is sustained by NYSDEC's robust fish stocking program. Each year, the agency releases over one million pounds of fish into public streams, rivers, lakes and ponds across the state. Locally, several varieties of fish - including Chinook and coho salmon, steelhead and brown trout - are reared at the Salmon River Fish Hatchery in Altmar.





2133 Co. Rte. 22, Altmar NY **SALMON RIVER** HATCHERY

Built in 1980, the Salmon River Fish Hatchery in Altmar stocks about 3.5 million trout and salmon each year. These include Chinook and coho salmon fingerlings and coho salmon and steelhead yearlings.


Fish are stocked in over 100 public waters, such as Lake Ontario, for two main purposes - to restore native species to waters they formerly occupied and to enhance recreational fishing. The hatchery now provides most of the fish for the multi-million dollar Lake Ontario fishery.

Weather permitting, the hatchery is open to the public from April 1 to Nov. 30. An annual open house takes place on the fourth Saturday in September. To learn more, go to www.dec.ny.gov/outdoor/21663. html or call **315.298.5051**.









1.800.248.4386 www.visitoswegocounty.com

OSWEGO RIVER

Phoenix, Fulton, Minetto, Oswego, NY

anking as Lake Ontario's second largest tributary, the Oswego River stretches approximately 23 miles from its convergence with the Seneca and Oneida rivers at Three Rivers Point to the port of Oswego.

Create and Follow a Plan

BEFORE ENTERING THE RIVER:

•It is mandatory to wear a U.S.

Coast Guard-approved life

•Wear boots with cleats or non-

•Understand the dangers

associated with the river

•Know your limitations

SAFETY

FIRST

vest*

slip soles

It offers two distinct fisheries – a natural fish habitat with limited human involvement south of the Varick Dam to Three Rivers Point and, from its mouth to the Varick Dam, year-round fishing adventure as Lake Ontario's various fish species move in and out with the seasons.

The fall run begins with king and coho salmon entering the river to spawn. By late October, the river also contains brown trout and hungry steelhead following the salmon's eggs. Plentiful all winter, brown trout and steelhead come to feed, bask in the river's warmer temperatures and spawn in the spring.

The cities of Fulton and Oswego have public fishing access along the river. In Fulton, there is a park with a hard surface launch ramp on the east side. In Oswego, a concrete walkway and railing line both sides of the river. Parking, restrooms and fish cleaning stations are also nearby.









1.800.248.4386 | www.visitoswegocounty.com

CRUISE INTO THE SUNSET

OSWEGO COUNTY has a long history as a major port and shipbuilding center. The industry thrived in the Oswego Harbor for more than 200 years with the building of schooners, tugboats, steamboats, canalboats and other boats. The oldest freshwater port in North America, the port of Oswego still welcomes ships from around the world as the first U.S. port of call on the Great Lakes.

With hundreds of lakes, rivers, streams and ponds, miles of shoreline and dozens of marinas and boat launches, Oswego County has countless water recreation opportunities for residents and visitors alike.

Enjoy the summer breeze on Oswego Harbor with an Oswego Sunset Tiki Tour. Each boat takes up to six people for a two-hour excursion led by a licensed captain. Guests are permitted to bring snacks and drinks onboard as they marvel at the famous Lake Ontario sunset. New in 2023, people can reserve a Tiki Party Dock. This provides a similar tropical experience and allows more guests to join the party as it stays docked at the marina.

Float back in time for a tour of the Oswego West Pierhead Lighthouse and learn about its history from knowledgeable guides. The boat departs from Wright's Landing Marina with up to six passengers. Offered by the H. Lee White Maritime Museum, the tours last approximately two hours including transit and give people the chance to enjoy breathtaking waterfront scenery while learning about the area's rich maritime heritage.

Captain your own boat into the sunset or rent a kayak for a harbor paddle. Launch into the north shore playland or experience the still waters of the reservoir. See p. 62 for information about marinas and launch sites to start your aquatic adventure.

For another view of the water, try "locking through" the Oswego Canal, part of the New York State Canal System. Boaters, kayakers and canoers alike enjoy this truly unique experience as well as the scenic vistas and friendly hospitality of the canal communities. See p. 64 for more information on the Oswego Canal.

Keep boating safety a top priority while exploring Oswego County's waters. Follow New York State boating laws, take a boating safety course, wear a personal flotation device and never use intoxicants while boating. Check the weather forecast before setting out and inform someone where you will be boating and when you plan to return.

See p. 62-63 for a list of marinas & boat launches.

Let your troubles drift away. Oneida Lake West Monroe and Constantia NY

Photo By Demetri Andritsakis



Sandy Creek NY SANDY POND

Located in northern Oswego County, Sandy Pond welcomes visitors to enjoy this unique habitat. Made up of North and South Sandy Pond, it is essentially a large bay off Lake Ontario. It is part of the 17-mile stretch of the Eastern Lake Ontario Barrier Beach and Wetland Complex which includes Sandy Island Beach State Park.

Residents and visitors enjoy great swimming, fishing and fun recreation at Sandy Pond. Pack up the family and picnic at the beach. Spend the afternoon paddling around the pond or viewing the many bird species. Cap off the day by watching an incredible sunset from a white sandy beach.

Immerse yourself in the great outdoors and experience all that Sandy Pond has to offer. The possibilities are as endless as the horizon.

| MARINA / LAUNCH SITE | LOCATION | GAS | DIESEL | DRY Dock | WINTER STORAGE | BOAT RENTALS | SEASON | SLIPS | TRANSIENT | MAX |
|--------------------------------------------------------------------------------------------------------------------|--------------------------|-----|--------|-------------|-------------------|-----------------|----------------|-------|-----------|-----|
| 43° North Marina 8 Weber Rd., Central Square 315.676.3531 43northmarina.com | 43 14.475, -76 07.750 | x | x | x | x | | Year- Round | 260 | 25 | 70' |
| Bayview Marina 24 Lakeshore Rd., Pulaski 315.761.9033 thebayviewmarina.com | 43 38.120, -76 11.192 | | | | | | May – Oct. | 66 | | 36' |
| Burt Goodnough's Marina East, Inc. 9245 NYS Rte. 3, Sandy Creek 315.387.5894 www.bgmarina.com | 43 67.711, -76 17.243 | x | | x | | x | Apr. – Dec. | | | |
| Canal Landing Marina 141 S. First St., Fulton 315.598.4399 | 43 19.392, -76 25.083 | | | | | | Apr. – Oct. | 22 | 22 | 42' |
| Charley's Boat Livery 82 McCloud Rd., West Monroe 315.668.6341 oneidalakefishin.com | 43 24.621, -76 69.199 | | | | | x | May – Oct. | | | |
| Clark's Marina 803 Lake St., Pulaski 315.298.5832 | 43 34.377, -76 12.053 | x | | | x | | May – Oct. | | 5 | 30' |
| Greene Point Marina, LLC 206 Greene Point Rd., Mannsville 315.387.3513 / 315.387.5226 gpmarina.com | 43 67.530, -76 18.060 | x | | | | x | Apr. – Oct. | | 20 | 32' |
| Johnson Bay Marina 136 McCloud Rd., West Monroe 315.561.3909 | 43 16.849, -76 4.0027 | | | | x | | Apr. – Nov. | | | |

| MARINA / LAUNCH SITE | LOCATION | GAS | DIESEL | DRY Dock | WINTER STORAGE | BOAT RENTALS | SEASON | SLIPS | TRANSIENT | MAX |
|--------------------------------------------------------------------------------------------------------------------------------------------|--------------------------|-----|--------|-------------|-------------------|-----------------|----------------|-------|-----------|------|
| La Parilla on the Water 24 E. First St., Oswego 315.216.4179 laparrillaoswego.com | 43 27.610, -76 30.600 | | | | | | May – Oct. | 5 | 5 | 141' |
| Oswego Marina 3 Basin St., Oswego 315.342.0436 portoswego.com/marina | 43 27.687, -76 30.638 | x | x | | | | May – Oct. | | | |
| Salmon Country Marina & Campgrounds 58 Mexico Pt. Dr. W., Mexico 315.963.8049 salmoncountryinc.com | 43 31.014, -76 15.063 | x | | | | | Apr. – Nov. | 100 | 10 | 45' |
| Salmon River Lighthouse & Marina 5 Lake Rd. Extension, Pulaski 315.509.4208 / 757.287.0426 SalmonRiverLighthouseMarina. com | 43 34.451, -76 12.133 | x | x | | | | May – Nov. | 24 | 4 | 30' |
| Sandy Pond Marina & Campground 3303 Co. Rte. 15, Sandy Creek 518.568.3737 | 43 37.903, -76 11.305 | x | | | | | Apr. – Nov. | 60 | 11 | 32' |
| Seeber Shores Marina 18 Marina Rd., Sandy Creek 315.686.8177 | 43 38.565, -76 10.060 | x | | | | | Apr. – Nov. | 30 | 5 | 27' |
| Winter Harbor Marina 604 Co. Rte. 37, Central Square 315.676.9276 winterharborlle.com | 43 14.650, -76 09.590 | x | x | | x | | Year- Round | | | |
| Wright's Landing Marina 29 Lake St., Oswego 315.343.8430 oswegony.org/government/ waterfront | 43 27.790, -76 31.160 | | | | x | x | May – Oct. | 223 | 57 | 60' |
| | | | | | | | | | | |

MARINAS

1.800.248.4386 | www.visitoswegocounty.com

THE OSWEGO CANAL

Phoenix, Fulton, Minetto, Oswego, NY

he Oswego Canal played a vital role in the settlement of Oswego County and early American history. After establishing the county in 1816, its leaders made completing the canal one of its first priorities. Completed in 1828, the Oswego Canal connected the Erie Canal to Great Lake Ontario and created a gateway to upper lake trade and migration.

Barges and packet boats carried farm products, commercial goods and passengers, as well as the innovations, ideas and the social movements that shaped 19th century America. Thousands of people worked in mills and factories along the canal which provided a means of escape for fugitive slaves and a strategic route for carrying supplies, arms and men in colonial wartime.

Over the years, the canal was reconstructed. Electronic machinery replaced hand-operated devices on the locks and today it is used primarily for recreation such as fishing, paddling and pleasure-boating.

| LOCK LOCATION PHONE DEPTH | DISTANCE |
|--------------------------------------------------------|---------------------------|
| LOCATION PHONE DEFIN | DISTANCE |
| Lock 1 to Lock 2 Phoenix 315.695.2281 10.2 Feet | 9 miles (54 min.) |
| Lock 2 to Lock 3 Fulton 315.592.4155 17.8 Feet | .6 miles (4 min.) |
| Lock 3 to Lock 5 Fulton 315.592.5349 27.0 Feet | 6.5 miles (39 min.) |
| Lock 5 to Lock 6 Minetto 315.343.5232 18.0 Feet | 3.3 miles (20 min.) |
| Lock 6 to Lock 7 Oswego 315.343.9001 20.0 Feet | .7 miles (4 min.) |
| Lock 7 to Lock 8 Oswego 315.343.6304 14.5 Feet | .4 miles (2 min.) |
| Lock 8 to Outlet Oswego 315.343.0280 10.4 Feet | 1.2 miles (7 min.) |

hlwmm.org

OSWEGO COUNTY

appreciate the unique beauty

of the historic Oswego River

Oswego Canal. Participants

launch in Fulton and Minetto

as they "lock through" the

and paddle their way into

Landina Marina.

events.

Oswego Harbor to Wright's

See p. 10-13 For a list of major

PADDLEFEST

Kayakers and canoeists

CANAL COMMUNITIES

Various Locations Along Southwestern Oswego County NY

he current Oswego Canal opened in 1917 to align with the Oswego River, which flows north into Lake Ontario. It is 24 miles long with seven locks - interestingly, there is no Lock 4. From Oneida Lake, the canal passes through Phoenix, Fulton, Minetto and Oswego before merging with Great Lake Ontario.

The canal helped shape these communities by delivering people, goods and ideas at every stop and this bond remains strong today. Come celebrate the canal with various events, historical exhibits, museums and unique eateries.

"Lock through" the canal and explore the cities, towns and villages nestled along its banks. Learn about its heritage and revel in its architecture – from a former drawbridge in Phoenix to the sweet smell of chocolate in Fulton. From the industrial beauty of the Minetto Bridge to a 1925 canal boat in Oswego. Discover remnants of original canal locks and nourish your explorer spirit by dining canal-side. Enjoy hometown hospitality all along the Oswego Canal!

<u>one</u>ida lake

Begin your journey on the historic Oswego Canal at Three Rivers Point, where the Oneida, Seneca and Oswego rivers all converge. The lakeside communities of Brewerton, Caughdenoy, Central Square, Hastings, Mallory, West Monroe, Constantia, Bernhard's Bay and Cleveland all reflect the region's colorful history, small town charm and beautiful vistas. **See p. 66 to learn more about the Oneida Lake area.**

PHOENIX

Pull up to the dock in Phoenix and receive a warm welcome from the Bridge House Brats, a communityoriented group of kids. They volunteer all summer to greet and help boaters with small errands such as grocery pick-ups, dog-walking and meal delivery from local restaurants. Visit the bridge house to learn about the former nearby drawbridge. Henley Park offers scenic respite and community events such as summer concerts. Heading toward Fulton, remnants of the old Erie Canal, including the former Hinmansville Lock, can be seen on the east bank of the Oswego River.

FULTON

The city of Fulton provides spectacular views of the Oswego Falls from the Oneida Street bridge. Explore a variety of restaurants, unique shops, beautiful parks and other amenities within walking distance of the canal. The Canal Landing Gazebo hosts free music and the CNY Arts Center is open for classes as well as browsing art displays, listening to concerts and watching theater performances.

<u>MIN</u>ETTO

Relax in Minetto's Riverview Park on the west side of the river. The park features a beautifully manicured landscape with picnic tables and a serene view of the architecturally stunning Minetto Bridge. Other amenities include a bathhouse and a convenient cartop boat launch. Traversing the canal, you can see the cellar entrance to a maze of caverns that were once used by the former Brosemer Brewery to store and transport beer.

<u>osw</u>ego

In the city of Oswego, specialty shops, attractions and restaurants line both sides of the Oswego River. Scenic riverside walkways in the downtown area provide calming relief from the bustle of city streets. Stroll along the river to a lakeside park or enjoy riverfront dining against the backdrop of a spectacular sunset. Browse a farmers' market for fresh produce, listen to local musicians playing near the water or drop a line for excellent shoreline fishing.

Rich in history, the Port City is also home to several local museums and historic sites of national significance **(see p. 18-23)**. Visit Fort Ontario State Historic Site, Safe Haven Holocaust Refugee Shelter Museum, H. Lee White Maritime Museum and the Richardson-Bates House Museum. Travel with a tour guide to learn more about the sights, sounds and tastes around you. Indulge in a food and history walking tour or take the haunted history walking tour – if you dare!

Enjoy great events featuring live music, crafts, vendors and food **(see p. 10-13)**. Outdoor recreation opportunities abound, with miles of hiking, biking and running trails, as well as kayak, canoe, paddleboat and water bike rentals at Wright's Landing Marina.

YOU'LL FIND IT ALL ON **THE NORTH** SHORE

At Nearly 80 Square Miles, Oneida Lake is the largest lake located entirely within New York State! Named for the

Oneida Nation of the Iroquois League, the lake's rich heritage dates back thousands of vears.

Learn about this early history at the Fort Brewerton / Oliver Stevens Blockhouse Museum. View historical artifacts and picnic on the earthen embankments of the original fort, which was shaped like an eight-pointed star positioned toward cardinal compass points.

An integral waterway for commerce, Oneida Lake's north shore was home to many prominent industries, including glass making. During the 19th century, much of the window glass in American homes was manufactured here. Local sand gave glass such an exceptional brilliance it was used by Corning Glass Works to make the lens for Palomar Observatory in California, once the world's largest telescope.

Known as the "Walleye Capital" of New York State, Oneida Lake remains a prime fishery. In the spring, these freshwater fish can be found in the lake's shallow waters near spawning areas and tributaries before heading out to deeper waters in the summer.

Walleye are the primary focus at NYSDEC's Oneida Lake Fish Culture Station in Constantia. Between 200 and 300 million eggs are collected and reared each year to stock the fishery with walleye fry and advanced fingerlings. The facility also cultivates tiger musky and works to restore rare or threatened fish species such as lake sturgeon. Other varieties of fish found in Oneida Lake include large and smallmouth bass, Northern pike and yellow perch.

In recent years, nationally televised fishing tournaments put Oneida Lake into homes across America, affirming the quality of this fishery. They include the Outdoor Channel's Ultimate Match College Tournament and ESPN's Bassmaster Memorial.

Charming restaurants, public and private water access sites, marinas and tackle shops all dot Oneida Lake's north shore, attracting water recreation enthusiasts from around the region. Motor out to Frenchman's Island to explore 28 acres of serene beauty, paddle in and out of dozens of coves along the shoreline or enjoy warm hospitality and a savory meal with refreshing lakeside views.

Motor up to enjoy waterfron



Oneida Lake is a prime spot for walleye, bass and yellow perch. Throughout the summer, a number of bass fishing tournaments come to the lake and in the winter, the north shore of Oneida Lake is a great spot for ice fishing. The Big Bay area freezes early and gives cold-weather anglers a great spot to find panfish.

BOATING

Part of the New York State Canal System, Oneida Lake offers boaters the chance to motor along the 21.5 mile historic Erie Canal from Sylvan Beach to Brewerton. There are also several launch sites and marinas available along the north shore and Oneida River channel for water access. See p. 62-23 for a full list of marinas.

SUNSETS

Take time to sit back and watch a beautiful sunset from the shores of Oneida Lake. Enjoy the view at Lakeview Park in Cleveland or the David C. Webb Memorial Park at Taft Bay in Constantia. For a truly serene viewing experience, head out on the lake and watch the sun set from a spot on the water!

SWIMMING / RECREATION

Have some fun along the north shore of Oneida Lake, Visit David C. Webb Memorial Park at Taft Bay in Constantia for a swim along the sandy shoreline or enjoy a game of beach volleyball, basketball, tennis or baseball. Head into nature with a trail walk. The playaround is a must for kids.

FOOD & BEVERAGE

Relax and take in a delicious meal from one of the eateries along the north shore. Satisfy your sweet tooth at a breakfast shop or quench your savory side at tap room. Find these and more on the north shore of Oneida Lake. Be sure to visit one of the waterfront restaurants for dinner with a view.



3 Hatchery Rd., Constantia NY **ONEIDA LAKE** HATCHERY

Built in 1992, the NYSDEC Oneida Fish Cultural Station in Constantia annually produces about 6,000 pounds of fish to stock Oneida Lake and other public waters.

Walleye are the primary focus of the facility's rearing program. Every year, staff collect and cultivate anywhere from 200 to 300 million eggs from Oneida Lake to effectively stock the fishery with walleye fry and advanced fingerlings. The hatchery rears the statewide supply of tiger muskellunge (muskies) and works to restore rare or threatened fish species such as lake sturgeon. paddlefish and round whitefish.

The Oneida Lake Hatchery is open to the public from April 1 to September 30. For more information. call 315.623.7311.



TAILWATER LODGE

35 Acre Resort with Private Fishing Access to the World-Renowned Salmon River 88 Luxurious Accommodations On-Site Restaurant & Bar Meeting and Event Facilities State-of-the-art Fitness Center Full Service Spa Indoor Pool and Outdoor Hot Tub





HOSPITALITY **IS OUR BUSINESS!**



Feel at Home with Us Whether it be for business or for leisure, both Clarion Hotel: Oswego and Best Western Plus: Oswego are your homes away from home. With an exceptional staff and luxurious amenities, you'll be at peak comfort with us!

Exceptional Diving

GS Steamers Bar & Grill has been serving patrons across the US for over 25 years. With everything from our award winning Cajun Chicken Pasta, to a bar favorite Brew Pub Burger, there is something for everyone! (315) 342-0000 • gssteamers.com



Winter 2023, Splash Indoor Water Park will open its doors to families everywhere! We'll be the perfect destination for your next party, family outing, or leisure day! splashinfo@bhgmail.com

(315) 343-1600

(315) 342-4040

1.800.248.4386 www.visitoswegocounty.com

PICKS

Swego County offers a host of attractions and activities to enjoy throughout the year. Check out these "Top 10 Picks" - sure to soothe the soul, satisfy curiosities and thrill adventure-seekers.

Featured prominently on this list are our abundant natural resources - prime for birding, boating, snowmobiling, scuba diving and more. Take a hike, grab a paddle or strap on your snowshoes to explore this scenic wonderland.

Explore Oswego County's fascinating heritage. Learn about the people and places that helped shape our communities and left their mark on the pages of American history. Take a driving tour of our historical mural collection or enjoy a walking tour with a local history guide.

Kick up the excitement with miles of ground-thumping racing, hours of guided fishing and days of camping adventure. Explore uncharted territory on the Tug Hill Plateau, stir up some fresh powder in the backwoods or enjoy the thrill of racers trying to climb "Lucifer's Ladder."

Whether you love to explore the outdoors, uncover history or expand your horizons, you'll find the opportunity in Oswego County.


FOR INFORMATION, CONTACT US: **OSWEGO COUNTY TOURISM OFFICE** 46 E. Bridge St.

Oswego NY 13126 315.349.8322 visitoswegocounty.com



Deer Creek Marsh, Richland NY LAKE **ONTARIO**

Lake Ontario, its tributaries and inlets provide endless recreation opportunities. Paddle the Oswego Harbor and Sandy Pond, watch wildlife at Derby Hill and Deer Creek or relax on the white sandy beaches of Mexico Point and Sandy Island to take in breath-taking sunsets.



Chateaugay Forest, Orwell NY TUG HILL/ **PUBLIC LAND**

Located between Great Lake Ontario and the Adirondack Mountains, the Tug Hill region is 2,100 square miles of year-round outdoor adventure. Summer fun turns to breath-taking fall foliage which becomes a winter wonderland with record snowfalls.

Salmon River Falls, Orwell NY



The Salmon River provides both peaceful serenity and thrilling adventure. Battle the rushing rapids on this Class III river and catch your breath on its calming currents. Hike the Salmon River Falls Unique Area and visit the Salmon River Fish Hatchery.



NYSDEC Dock, Cleveland NY

ONEIDA LAKE

Dozens of restaurants, marinas and boat launches line the north shore of Oneida Lake making it a haven for boating and recreation. Cruise part of the historic Erie Canal, explore Frenchman's Island or drop a line into the waters of New York's "Walleye Capital."



Starr Clark Tin Shop, Mexico NY HISTORIC SITES

Explore our rich heritage in museums and historic sites across Oswego County. Learn about the Oswego Canal, the Underground Railroad and the only U.S. shelter for Holocaust survivors. Visit Fort Ontario to witness military life from the 18th century to today.



Salmon River, Altmar NY

GUIDED **FISHING**

Experience the thrill of charter fishing on Great Lake Ontario or the beautiful Oneida Lake. Fish for trophy salmon, trout and steelhead on a guided trip on the world-famous Salmon River, the Oswego River or other Lake Ontario tributaries.

Various Locations

reservoirs.



Brewerton, Fulton, Oswego RACETRACKS

Start your engines and get your heart thumping with the thrill of the race! From high-powered supermodifieds to dirt-kicking big blocks, from go-karts to motocross, racing is in our veins. Legendary speedways dot the landscape with weekly racing schedules.



CANDEING/ KAYAKING

Miles of scenic waterways provide opportunities for paddlers of all skill levels. Boat safely as you look for historic landmarks, "lock through" the Oswego Canal and watch for bald eagles and blue heron along our pristine rivers and

Various Locations UNIQUE CAMPING

Choose from thousands of campsites! From rustic wilderness to calming waterfronts, experience camping in your own style. Take on the challenge of tenting in the backwoods or enjoy all the comforts of home in a spacious RV or cabin rental.



Winona Forest, Boylston NY

MOTORIZED TRAILS

With the highest snowfall east of the Rocky Mountains, the Tug Hill Plateau beckons snowmobile enthusiasts from across the region. When the snow melts, ATV riders look forward to exploring extensive family-friendly trail networks across Oswego County.

AN ABUNDANCE OF PUBLIC LAND

• Swego County has some of the highest snowfall totals east of the Rocky Mountains, making it a haven for winter enthusiasts. Winona State Forest, located in the foothills of the Tug Hill Plateau, is a prime spot for adventurers to get in on this action! Come join in the fun in northern Oswego County by exploring the well-groomed trail network in this vast winter wonderland. Enjoy fat bike riding, snowshoeing, cross-country skiing, snowmobiling, dog sledding and more!

See p. 40 for four seasons of fun on other public lands.



DOG SLED <u>Rac</u>ing

People from across the eastern corridor of the United States and Canada are drawn to the trails at Winona State Forest recreation area thanks to lake effect snowfall, which provides ideal conditions for dog sled racing, or mushing.

Every year, the Pennsylvania Dog Sled Club presents the Tug Hill Challenge, a two-day internationally-sanctioned event. The dog sled race is open to all skill levels and various sled team sizes. It includes other races such as skijoring (cross-country skiing with a sled dog), fat bikejoring (fat biking with a sled dog) and the canicross (cross-country running with a sled dog).

Residents and visitors in Winona State Forest will often see mushers out on the trails practicing for the next race or enjoying the beauty of an Oswego County winter.



LAKE ONTARIO **OSWEGO, NY** SWEGO, NEW YORK



WORLD CLASS FISHING

Experience the #1 professional full-service charter fishing adventure on Lake Ontario aboard TOP GUN and SON OF A GUN. With the largest boats, decades of knowledge, and state-of-the-art equipment, we have what any angler would dream of for a day on the water with memories to last a lifetime.

- Captain Greg and his son, Captain Chad, have over 50 years of professional charter fishing experience on Lake Ontario
- Enjoy catching trophy King and Coho Salmon, Steelhead, Brown Trout and Lake Trout
- Spacious 41' Albemerle & 40' Jersey
- 4, 6, 8 & 10 hour charters up to 6 guests
- Great for beginners, kids, families or pros
- Full size bathroom on board





BOOK NOW

1-315-343-8171 1-800-346-6533



ABOUT US

Our 35+ year reputation has grown to include guests from around the world. Whether you are preparing for the critical business meeting, or entertaining, hosting family reunions or preparing for that fishing trip of a lifetime, K&G Lodge is prepared to accommodate your needs.

"The lodge and rooms were immaculate and comfortable -- hospitality was welcoming. The boat and fishing gear was amazing -- latest technology along with a professional first mate and a terrific captain, technically and socially. I can't talk enough about our trip."



www.kglodge.com cabins@kglodge.com



fishing@kglodge.com

www.kglodge.com

74 Oswego County Visitor Guide

- 16 Cabins
- 8 Lodge Rooms
- Seasonal RV Sites
- Free Wifi
- Walking Trails
- Pavilion
- & More

1-800-346-6533 1917 County Route 1, Oswego, New York

CONTACT US



VISITOSWEGOCOUNTY.COM

OSWEGO COUNTY TOURISM OFFICE

46 East Bridge Street Oswego, NY 13126 315.349.8322